

# Planning Proposal Amendment to the Greater Taree Local Environmental Plan 2010

Lot 612 DP 1160096, Blackhead Road, Hallidays Point



January 2016

## **TABLE of CONTENTS**

Introduction	3
Site details	3
Objectives	
Explanation of Provisions	5
Zoning Changes	
Lot Size Controls	
Height of Buildings	6
Justification of Provisions	
Need for the planning proposal	6
State and Commonwealth Interests	
Mapping	17
Attachment	
	Site details Objectives Explanation of Provisions Zoning Changes Lot Size Controls Height of Buildings Floor Space Ratio. Justification of Provisions Need for the planning proposal Relationship to Strategic Planning Framework Environmental Social and Economic Impact State and Commonwealth Interests Mapping Community Consultation Project Timeline

## 1.0 Introduction

This planning proposal seeks to amend the *Greater Taree Local Environmental Plan 2010* (LEP 2010) to provide for residential development adjoining the Tallwoods Village.

Lot 612 Blackhead Road, Hallidays Point has been identified as an extension of the Tallwoods Village in local strategies since 2000 and is consistent with the *Mid North Coast Regional Strategy 2006-2031*. In 2006, the process to rezone the land for residential purposes commenced, however given the changing legislative requirements, the applicant was advised that they would need to lodge a planning proposal under the 'gateway planning process', being this document.

To facilitate the development of the land, changes are required to the *Greater Taree Local Environmental Plan 2010* (LEP 2010). This planning proposal outlines the characteristics of the site, how the proposed development is consistent with the planning controls and the amendments that are proposed to the LEP. In summary, the change involves including the site in the General Residential (R1) zone which would provide for conventional residential development of the land, with a small portion of the site being included in the Environmental Management (E3) zone to protect an area with ecological value.

### 1.1 Site details

The subject land is located in Hallidays Point which is south-east of the regional centre of Taree and north of Forster. Hallidays Point is approximately 250km north east of Sydney within the Mid North Coast region.

The subject site adjoins the Tallwoods Village and is located south west of the existing developed areas. Tallwoods is located in the Hallidays Point area which is comprised of four (4) village areas and rural residential estates as shown in Figure 1.

The following table provides the specific details of the site.

Site Address	Lot 612 Blackhead Road, Hallidays Point
Real Property description	Lot 612 DP 1160096
Site Area	Approximately 17.02 hectares
Current zone	RU1 Primary Production

The site is currently used for small scale low intensity grazing activities and contains agricultural infrastructure, fencing, dams and feed bins.

The topography of the land is described as undulating with gradual slopes between 3-4 degrees grading down from the north-west corner of the site to the south and east.

There are no creeks or major watercourses within the site. Small ephemeral gullies drain the land and cross the north eastern corner of the site and drain the southern part of the site to Blackhead Road.

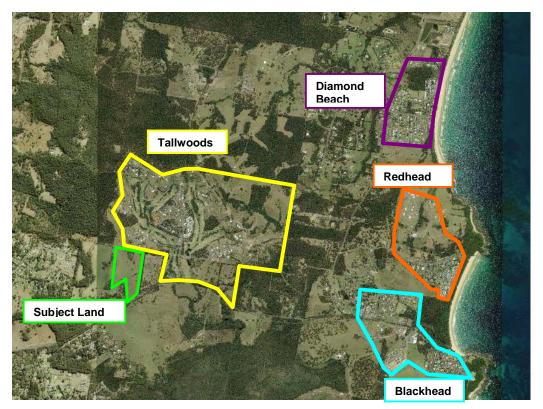


Figure 1 – Local context of Tallwoods in Hallidays Point [Source: LPMA SIX Maps]

The subject site has cleared grassland areas with small areas of highly disturbed woodland/forest. Vegetation is almost entirely modified from the indigenous vegetation community that would have existed over the land, other than small remnants of native trees comprising the disturbed woodland/forest areas. Ecological investigations identified that there is a small area of freshwater wetlands located in the small ephemeral gully crossing the north east corner of the site.

Figure 2 shows the existing Primary Production (RU1) zone that applies over the site and an aerial of the site.

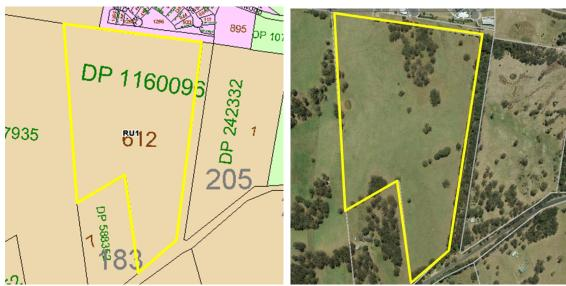


Figure 2 - site zone and aerial photograph

## 2.0 Objectives

The key objective of the planning proposal is to extend the residential area of the Tallwoods Village. This site provides a more gentle sloping landscape than that provided elsewhere in the village and will enable a more conventional residential development. In addition, parts of the site with ecological values (containing Freshwater Wetlands Endangered Ecological Communities (EEC)) will be protected within an Environmental Management (E3) zone.

## 3.0 Explanation of Provisions

To enable the development the following amendments to LEP 2010 are required. The proposed changes have been determined on the basis of constraints identified for the land, and the needs of future residential development lands.

## 3.1 Zoning Changes

The following zone changes will apply:

- General Residential (R1) zone (approx. 15.8 Ha) will apply to all of the capable land identified for future growth. The areas which form drainage corridors etc, have been kept in the General Residential zone as the layout of the future residential development will be determined when more detailed planning applications are undertaken
- Environmental Management (E3) zone (approx. 1.2
   Ha) has been placed over the north-eastern corner of
   the site which includes the small wetland area
   identified as EEC in the ecological assessment for the
   site. This portion of the site includes all of the
   drainage corridor which will buffer the area and
   provide an area for rehabilitation of the wetland in the
   future.



### 3.2 Lot Size Controls

To facilitate subdivision of the land in a manner consistent with the proposed residential zone, the lot size controls over the land will be modified as follows:

- General Residential zoned areas 450m<sup>2</sup>
- Environmental Management zoned areas 40 hectares



## 3.3 Height of Buildings

The land is not currently subject to height of building controls. To facilitate building development on the land in a manner consistent with the proposed zonings the following controls will be added as follows:

- General Residential zoned areas 8.5m
- Environmental Management zoned areas no control



## 3.4 Floor Space Ratio

The land is not currently subject to floor space ratio controls. To facilitate building development on the land in a manner consistent with the proposed zonings the following controls will be added as follows:

- General Residential zoned areas 0.6:1
- Environmental Management zoned areas no control.



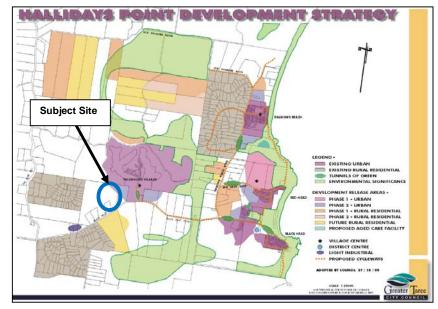
## 4.0 Justification of Provisions

## 4.1 Need for the planning proposal

## 4.1.1 Is the planning proposal a result of any strategic study or report?

Planning for the urban expansion at Tallwoods has been the subject of Council

strategies since 2000 when it was identified in the Hallidays Point Development Strategy (map to right). Part of this site was identified as Phase 2 urban which could commence rezoning following the release of Phase 1 urban areas. The Phase 1 areas in the strategy have been rezoned for residential purposes. Including this proposal, approximately 50% of the Phase 2 areas will be rezoned for residential purposes.



In 2005, Council prepared the *Greater Taree Draft Conservation and Development Strategy* for the local government area. The Strategy identified the subject land as 'Urban Expansion' consistent with the Hallidays Point Strategy. While this Strategy was not endorsed by the NSW Department of Planning and Environment, many of the future development areas were included in the *Mid North Coast Regional Strategy 2006-2031*. At this time, the majority of the site was identified as a proposed urban area.

Consistently over the last 16 years the site has been identified as being suitable for the residential expansion of the Tallwoods Village.

# 4.1.1 Is the planning proposal the best means of achieving the objectives or intended outcomes, or is there a better way?

The planning proposal is the appropriate and most transparent means of achieving the objectives for this site. The existing zoning and lot size controls do not enable the development of residential development opportunities and therefore changes to the planning controls are necessary to achieve the desired residential development outcome.

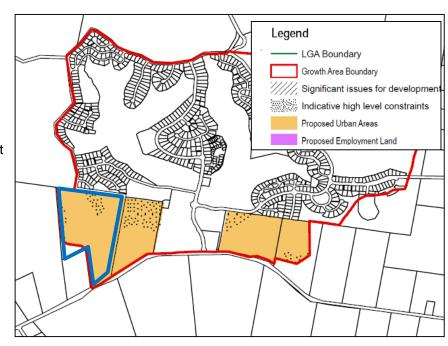
## 4.2 Relationship to Strategic Planning Framework

# 4.2.1 Is the planning proposal consistent with the objectives and actions of the applicable regional strategy?

The *Mid North Coast Regional Strategy* 2006-31 identifies the majority of the site as a proposed urban area as shown in the map below.

The environmental constraints identified in the Strategy have been assessed and the results provided in this planning proposal. The residential zoning of the land will provide for conventional housing development that is consistent with the character of the surrounding area, and is consistent with the objectives of the Strategy.

A large portion of the Tallwoods Village comprise of residential lots with steep slopes, which provide a range of

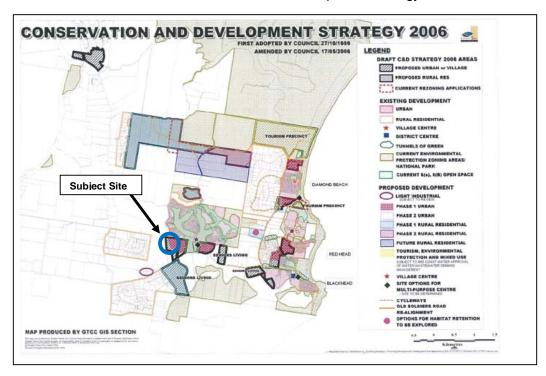


constraints for buildings and their access. As a result, land within the Village that are not constrained by steep slopes, have been developed rapidly and are in short supply. The rezoning of this site will provide more affordable sites for conventional housing to meet this market demand. In this regard, the proposal is consistent with a key challenge and principle of the Regional Strategy by providing an increased range of housing choices in the Tallwoods Village to meet local demand.

# 4.2.2 Is the planning proposal consistent with a council's local strategy or other local strategic plan?

As mentioned in section 4.1.1 and 4.2.1, the land is identified in the following local strategies:

- Hallidays Point Development Strategy 2000
- Draft Hallidays Point Conservation and Development Strategy Review 2006 (shown below)
- Draft Greater Taree Conservation and Development Strategy 2006.



# 4.2.3 Is the planning proposal consistent with applicable State Environmental Planning Policies?

### 4.2.4

### Koala Habitat Protection (SEPP 44)

This policy requires that the site be surveyed to determine if land constitutes potential or core koala habitat. Investigations by Conacher Travers in 2003 revealed that there were koala feed tree species on the site that may constitute potential koala habitat (in the woodland vegetation communities). The investigations concluded that vegetation on this site would be unlikely to constitute core koala habitat. Further investigation was undertaken in October 2015 by Naturecall Environmental (see attachment) which included targeted search for koalas and koala activity using diurnal searches, spotlighting and spot assessment technique. No koala activity was detected on the land by the surveys and the land does not constitute core koala habitat.

## Remediation of Land (SEPP 55)

This policy requires potential contaminated land be considered in terms of whether the land is contaminated and, if so, will it be suitable for the use or will it need to be remediated. This site has been used for generally low intensity agricultural uses. There is no evidence of past uses being significantly contaminating. It is possible that there may be low levels of contamination in some areas used for treatment of

stock with veterinary chemicals, such as around the cattle yards. A preliminary investigation will be undertaken following a Gateway determination to determine if any contaminated areas are, or are likely to be, present on the land and whether any remediation is necessary.

## Rural Lands 2008 [SEPP (Rural Lands)]

The aim of this policy is to facilitate the orderly and economic use of rural lands. The SEPP requires consistency with the Rural Planning Principles outlined in the SEPP, which is provided in the following table.

Clause 7 Principles	Comment
(a) the promotion and protection of opportunities for current and potential productive and sustainable economic activities in rural areas	The site is not highly productive agricultural land, and only supports low scale hobby farming type activities. The change of these lands from agricultural use will not result in significant loss of productive agricultural land or of opportunity for sustainable rural activities.
(b) recognition of the importance of rural lands and agriculture and the changing nature of agriculture and of trends, demands and issues in agriculture in the area, region or State	The subject land is not highly productive agricultural land and is not important for agricultural production in the locality.
(c) recognition of the significance of rural land uses to the State and rural communities, including the social and economic benefits of rural land use and development	The planning proposal does not result in the loss of rural land uses which are important for the social and economic benefits or rural communities. The planning proposal supports local growth in accordance with the local and regional strategy and provides for maintenance and enhancement of services for the local community.
(d) in planning for rural lands, to balance the social, economic and environmental interests of the community	The proposal is balanced and provides social and economic benefits for the community. The local and regional strategies provide for a balanced approach for development and include urban growth over the subject land.
(e) the identification and protection of natural resources, having regard to maintaining biodiversity, the protection of native vegetation, the importance of water resources and avoiding constrained land	The planning proposal affects land which has been modified from past activities and has minimal biodiversity values. A small area of wetland EEC located in the north eastern corner of the site will be protected by an Environmental Management zone.
(f) the provision of opportunities for rural lifestyle, settlement and housing that contribute to the social and economic welfare of rural communities	The planning proposal provides for development in a manner identified in local and regional development strategies for the area which adds to the social and economic welfare of the community.
(g) the consideration of impacts on services and infrastructure and appropriate location when providing for rural housing	Relevant service providers will be consulted. The proposal will have access to reticulated water, sewer, power and telecommunications, which may need to be augmented to support the future development.
(h) ensuring consistency with any applicable regional strategy or any applicable local strategy endorsed by the Director-General	The planning proposal is consistent with the <i>Mid North Coast Regional Strategy</i> and local strategies.

While the site is included in the Primary Production (RU1) zone, it is not highly productive agricultural land. In addition, this site has been identified for residential development in local and regional development strategies for over 16 years. The proposal provides residential land in a manner consistent with the Council's strategies and plans for the area.

# 4.2.5 Is the planning proposal consistent with applicable Ministerial Directions (Section 117 directions)?

The following Ministerial Directions are applicable to the Planning Proposal:

Direction	Comment	Consistency with direction
1.2 Rural Zones	This direction requires that land zoned rural must not be rezoned to a residential, business, industrial, village or tourist zone unless it is supported by a local or regional strategy, which considers the objectives of the direction, or is a proposal of minor significance.	The proposal is consistent with the future urban growth areas identified in the <i>Mid North Coast Regional Strategy</i> .
1.5 Rural Lands	This direction requires that a rezoning must be consistent with the Rural Planning Principles and Subdivision Principles contained in State Environmental Planning Policy (Rural Lands) 2008.	An assessment of the Rural Planning Principles is provided in section 4.2.3 and concluded that the planning proposal is consistent with the principles. In addition, the proposal is consistent with the <i>Mid North Coast Regional Strategy 2006.</i>
2.1 Environmental Protection Zones	This direction requires the protection of environmentally sensitive areas.	The ecological investigations by Naturecall Environmental (see attachment) identified a small area of freshwater wetland in the north eastern corner of the site which, based on the precautionary principle was found to be an Endangered Ecological Community (EEC). The planning proposal requires that part of the site is to be included in the Environmental Management zone.
2.3 Heritage Conservation	This direction aims to consider the conservation and protection of items of heritage and Aboriginal cultural significance.	The site does not contain any potential or listed heritage items.  In regard to Aboriginal cultural significance an AHIMS search was undertaken but did not identify any sites or places on the land or surrounding area. The site is 'disturbed land' and application of the Due Diligence Code of Practice for the Protection of Aboriginal Objects in New South Wales would suggest that further investigation would not be required (for Part 4 development). Consultation with OEH will determine if any additional assessment is required.
3.1 Residential Zones	This direction requires that the planning proposal should:  (a) broaden the choice of building types and locations available in the housing market, and  (b) make more efficient use of	The General Residential zone allows for a range of residential uses that can provide housing choice in the Hallidays Point area. The type, density and design will be determined through the subsequent development applications.

Direction	Comment	Consistency with direction
	existing infrastructure and services, and  (c) reduce the consumption of land for housing and associated urban development on the urban fringe, and (d) be of good design.  (5) A planning proposal must, in relation to land to which this direction applies:  (a) contain a requirement that residential development is not permitted until land is adequately serviced (or arrangements satisfactory to the council, or other appropriate authority, have been made to service it), and  (b) not contain provisions which will reduce the permissible residential density of land.	Relevant service providers will be consulted. The proposal will have access to reticulated water, sewer, power and telecommunications, which may need to be augmented to support this future development.  The proposal is also consistent with the Mid North Coast Regional Strategy 2006.
3.4 Integrating Land Use and Transport	This direction requires the planning proposal to give effect to policies aimed at improving transport oriented design in urban areas.	This site is located in a coastal village with limited access to public transport. A bus service connects the Village with Taree and Forster and runs four (4) times a day Monday-Friday and two (2) times a day on Saturday. The bus route passes the subject site, providing alternatives to cars for transport.  In addition, the direction provides that a Planning Proposal can be inconsistent with the Direction where it is consistent with the Mid North Coast Regional Strategy 2006.
4.4 Planning for Bushfire Protection	This direction given the site is mapped as bushfire prone land.	Consultation with the NSW Rural Fire Service will be undertaken prior to exhibition to ensure that the NSW Rural Fire Service has no objection to the development of the land and that suitable asset protection zones can be implemented, if required.
5.1 Implementation of Regional Strategies	This direction requires that the proposal be consistent with the <i>Mid North Coast Regional Strategy 2006</i> .	The proposal is consistent with the future urban growth areas identified in the <i>Mid North Coast Regional Strategy</i>
6.1 Approval and Referral Requirements	This direction ensures the proposal encourages the efficient and appropriate assessment of development by minimising the need for concurrence with or referral to the Minister or a public authority.	The planning proposal does not create any additional requirements for concurrence with or referral to the Minister or public authority beyond existing planning requirements.

## 5.0 Environmental Social and Economic Impact

# 5.1 Is there any likelihood that critical habitat or threatened species, populations or ecological communities, or their habitats, will be adversely affected as a result of the proposal?

The site is highly disturbed and modified. It has been cleared for past activities and contains only remnant native trees scattered amongst the grasslands. An ecological assessment of the land was undertaken in October 2015 by Naturecall Environmental (see attachment) which involved survey of the flora and fauna present on the land and the likely ecological values as habitat or corridors. The ecological assessment found that the only constraint to development is a small area of freshwater wetland located in an ephemeral drainage line in the north eastern corner of the site. Development of this area would most likely result in a significant impact as it is the only known local occurrence of the EEC in the area. This area is to be zoned Environmental Management (E3) to provide for protection and management of the EEC. The impacts of the proposal on other habitat and corridor values would not be significant.

# 5.2 Are there any other likely environmental effects as a result of the planning proposal and how are they proposed to be managed?

Given the disturbed nature of the land, few significant environmental constraints have been identified. The following environmental issues have been examined based on review of the previous reports and available information for the land.

### 5.2.1 Visual

The site is not highly visible in the surrounding visual catchment. The development outcomes that could result from the planning proposal are consistent with the existing Tallwoods development. There is an existing tree lined frontage along the Blackhead Road frontage (see photograph) which should be retained/enhanced as sought in the local strategies.



Google Street view of Blackhead Road frontage

## 5.2.2 Ecological

As mentioned previously, Naturecall Environmental was engaged to undertake an ecological assessment of the site (see attachment). The assessment identified that there is a freshwater wetland located in the small ephemeral gully crossing the north east corner of the site. It is important to retain the wetland, but also ensure drainage to the wetland is maintained. To address this issue the area is proposed to be included in the Environmental Management (E3) zone for protection.

### 5.2.3 Soils

Soils over the land are generally comprised of consolidated materials. The slopes over the land are not considered steep and there is no evidence of slope instability over the land.

Mapping from LEP 2010 indicates that the site does not contain acid sulfate soils. As outlined in section 4.2.3 there is minimal likelihood that soil contamination exists given the agricultural use of the site. An investigation will be undertaken after the Gateway determination and if required remediation will be undertaken.

### 5.2.4 Stormwater

The subject site is elevated and would not be identified as flood prone land.

The site is drained via existing ephemeral gullies and freely drains to the south and south west. The gully through the north eastern corner of the site also conveys flows from a small area of residential developed land in Tallwoods. This gully has been included in an environmental zone to maintain the flows through the gully.

The site drains to Frogalla Swamp and any future subdivision layout would need to provide large drainage reserves for water detention and install water quality structures to treat drainage form the site. Stormwater from the site would be controlled to meet Council requirements for stormwater quality and quantity.

### 5.2.5 Traffic

Vehicular access to the site is available from The Pulpit which is a perimeter collector road for the Tallwoods Village that carries traffic from the western parts of the village to the main entrance at Blackhead Road. Traffic from the site will travel along The Pulpit to Grange Avenue, and then to the Boulevarde which connects with Blackhead Road as the main entrance to the Tallwoods Village. All these roads are constructed as wide roads with high capacities that carry large volumes of traffic from the existing Tallwoods Village areas and would be capable of taking the additional traffic loads. Some treatment of intersections may be required as a result of additional traffic assessment for future development applications.

Vehicular access to Blackhead road will not be permitted, however a gated access for a fire trail may be provided. The land to the east is also identified for future urban use. A future connection road will provide access to Grange Avenue when that land is developed.

## 5.2.6 Bushfire

The subject land is partly identified as Bushfire Prone Lands. The Bushfire Prone Lands map below applies to the site and includes:

- minimal Bushfire Prone vegetation on site
- limited to small woodland pockets on site and along western boundary
- narrow remnants of forest vegetation in road reserve and private land to the east
- buffers areas from this vegetation cover much of the site.

Compliance with the NSW Rural Fire Service Guideline Planning for Bush Fire Protection 2006 would be easily achievable for residential development of the land as follows:

- required Asset Protection Zones could be incorporated for the development edges to bushfire prone vegetation. Woodland vegetation within the site would be no threat if managed as currently occurs
- a high level of access is available with alternate emergency access possible to Blackhead Road. Future access can incorporate a circulating road system to provide alternate access where necessary
- water supply and hydrants for fire fighting supply will be provided throughout future development
- services can be provided to future development in a compliant manner.

As outlined in section 4.2.4, consultation with the NSW Rural Fire Service will be undertaken prior to exhibition to ensure that they have no objection to the development of the land and that suitable asset protection zones can be implemented, if required.

### 5.2.7 Heritage


There are no items of European heritage identified on the land. Here are no heritage items listed on adjoining lands or on any land in close proximity to the subject land. The land does not contain any buildings or structures which would be considered to have heritage values.

A search of AHIMS has been undertaken for the land and no Aboriginal Site or Places have been identified on or near the land. The land is disturbed by past activities and does not include landscape features which indicate the possible presence of Aboriginal objects. Consideration of the *Due Diligence Code of Practice for the protection of Aboriginal Objects in New South Wales* would suggest that investigation would not be required in relation to those areas which are 'disturbed land' or do not contain relevant landscape features.

Consultation with the Office of Environment and Heritage will determine if any additional Aboriginal Cultural heritage assessment is required.

### 5.2.8 Land Supply

The availability of land in Tallwoods has been examined in some detail. While there are undeveloped lots in the existing village area and areas of land zoned for



residential use which have not yet been subdivided, there is minimal land available for simple residential development.

When Tallwoods was first developed, there was a rapid take-up of land in the first releases which were located in the southern parts of the site over the areas with gentler slopes where conventional housing forms could be constructed. These southern areas have been largely developed and there are few vacant lots in this area.

Other areas of the village are comprised of steeply sloping lots which do not facilitate conventional building forms and require site specific design solutions with significant allowance for the steep slopes as can be seen in the following photos:





These lots are difficult to build on and have a limited market. There are very few lots left in the Tallwoods Village that provide opportunities for more affordable conventional housing options.

Land in the north eastern parts of the village area are zoned for standard residential development, however due to development costs on steeply sloping land and the limited market for such lots, the owner is currently developing the residential zoned land as large rural residential sized lots.

Given the limited supply of small residential lots which are suitable for more conventional housing, there is a demand for such lots and the subject site can supply such lots to meet this demand.

# 5.3 Has the planning proposal adequately addressed any social and economic effects?

The subject land is currently utilised for limited low scale grazing purposes and there would be no loss of significant agricultural production as a result of the proposal.

The proposal provides growth in the area consistent with the local strategies which promotes social and economic benefits for the area. The proposal will provide land suitable for conventional residential development which is not well supplied in the Tallwoods Village and will provide a broader range for the local market. Once approved the development will support the local construction industry and maintain/increase employment in this industry.

The site does not contain any items of European Heritage and would be unlikely to contain any items of significance. Due diligence investigation of the land has not identified a high likelihood of the presence of Aboriginal cultural heritage items on the land. Further investigation of Aboriginal cultural heritage significance can be carried out following a Gateway determination, or during the development application process.

## 6.0 State and Commonwealth Interests

## 6.1 Is there adequate public infrastructure for the planning proposal?

The proposal provides for a small amount of village expansion and does not involve a significant population increase. Servicing for the area is provided on the basis of the local growth strategies.

Service infrastructure required for the proposed subdivision will be for water, sewer, electricity and telecommunications. Water and sewer will be provided by MidCoast Water's reticulated water and sewerage systems. The site adjoins existing electricity services and will have access to electricity services, subject to necessary augmentation and reticulation in construction. Telephone services are available in the area and can be extended to future subdivision on the land. Public infrastructure is considered adequate for the proposal. Consultation will occur with the service authorities following a Gateway determination.

# 6.2 What are the views of State and Commonwealth public authorities consulted in accordance with the Gateway determination?

Further consultation will occur with public authorities as required by the Gateway determination. The following authorities have been identified as requiring consultation.

- Office of Environment and Heritage Aboriginal cultural assessment
- NSW Rural Fire Service Bushfire assessment.

## 7.0 Mapping

Mapping has been prepared for the planning proposal as shown below. Maps consistent with the LEP will be prepared for exhibition.

### Zone:

Existing – Primary Production (RU1)

Proposed – General Residential (R1) and
Environmental Management (E3)



### Lot size:

Existing – 40Ha for Primary Production Proposed – 450m² for General Residential and 40 Ha for Environmental Management



## Height of buildings:

Existing – not applicable Proposed – 8.5m for General Residential and not applicable for Environmental Management



### Floor Space Ratio:

Existing – not applicable Proposed – 0.6:1 for General Residential and not applicable for Environmental Management



## 8.0 Community Consultation

The Gateway determination will specify the community consultation that must be undertaken for the planning proposal. It is considered appropriate that the proposal be placed on exhibition for 28 days, being Council's standard minimum rezoning exhibition period. During the exhibition period it is proposed to:

- advertise the planning proposal in a local paper;
- provide information about the planning proposal at the Council's Administration Building, Hallidays Point and Taree Library. Council's website will also have available all relevant documents; and
- notify surrounding residents via a letter.

# 9.0 Project Timeline

The following timeline is anticipated for the planning proposal:

Task	Responsibility	Timeframe	Date (approx)
Draft planning proposal reported to Council for consideration	Greater Taree City Council		January 2016
Lodgement of planning proposal for Gateway determination	Greater Taree City Council		February 2016
Gateway determination	Department of Planning and Environment	4 weeks	March 2016
Additional investigations and assessments prepared	Proponent/Greater Taree City Council	20 weeks	July 2016
Exhibition of planning proposal	Greater Taree City Council	Minimum 28 days	August 2016
Planning proposal reported to Council	Greater Taree City Council	4 weeks	September 2016
Making of Local Environmental Plan	Minister for Planning and Environmental	6-8 weeks	November 2016

## 10.0 Attachment

**Ecological assessment** 



# Statutory Ecological Assessment:

# **Project:**

Proposed Residential Development on Lot 612 DP 1160096, Blackhead Road, Halliday's Point.

# **Client:**

Coastplan Group Pty Ltd

September 2015



## **Document Status**

Version	Purpose	Author	Reviewed By	Approved By	Date
Rev 1	Draft	Karl Robertson	Jason Berrigan	Luke Bowden	29/9/2015

## **Document Control**

Copy No.	Date	Type/Via	Issued to	Name	Purpose
1	30/9/2015	Electronic/ Email	Coastplan Group	Gavin Maberly- Smith	Client Review
2	30/9/2015	Electronic/ Email	Naturecall	Ashley Parker	File Copy

Project Number: EC1089

Our Document Reference: EC1089-BEC-REP-0001-BlackheadRdSEA-rev1.0

This document has been prepared to the requirements of the client identified on the cover page and no representation is made to any third party. It may be cited for the purposes of scientific research or other fair use, but it may not be reproduced or distributed to any third party by any physical or electronic means without the express permission of the client for whom it was prepared or Biodiversity Australia Pty Ltd.



# Contents

Exe	cutive	e Summary	7		
1.0	0 Introduction				
2.0	Bac	kground Information	8		
	2.1.	Key Definitions	8		
	2.2.	Location of the Study Site	9		
	2.3.	Development Proposal	9		
	2.4.	Soils, Topography and Geology	9		
	2.5.	Landuse and Disturbance History	9		
	2.6.	Adjacent Developments and Activities	13		
3.0	Sur	vey Methods	13		
	3.1.	Flora	13		
		3.1.1. Known Threatened Flora Records	13		
		3.1.2. Survey Methods	14		
	3.2.	Fauna	15		
		3.2.1. Survey Methods	15		
	3.3.	Survey Limitations	16		
		3.3.1. Flora	16		
		3.3.2. Fauna	17		
4.0	Sur	vey Results	17		
	4.1.	Overview of Site Vegetation Communities	17		
	4.2.	Threatened Ecological Communities and Populations	18		
		4.2.1. Study Area EECs	18		
		4.2.2. Other listed TECs and Endangered Populations	25		
	4.3.	Threatened Flora	30		
		4.3.1. Result of Threatened Flora Survey	30		
		4.3.2. Potential Occurrence Assessment	30		
	4.4.	Fauna Survey Results	31		
		4.4.1. Habitat Evaluation	31		
		4.4.2. Observed/Detected Fauna	37		
	4.5.	Corridors and Key Habitats	38		
		4.5.1. Regional and Sub-Regional Corridors	38		



		4.5.2. Local Corridors and Habitat Links	39		
		4.5.3. Key Habitat	39		
	4.6.	Locally Recorded Threatened Fauna	41		
	4.7.	Potential Occurrence Assessment	42		
		4.7.1. New South Wales	42		
		4.7.2. Commonwealth	44		
5.0	SEP	P 44 - Koala Habitat Assessment	49		
	5.1.	Potential Koala Habitat Assessment	49		
		5.1.1. Introduction	49		
		5.1.2. Assessment	49		
	5.2.	Core Koala Habitat Assessment	49		
6.0	Impa	act Assessment	49		
	6.1.	Direct Impacts	49		
	6.2.	Indirect Impacts	50		
7.0	Rec	ommendations	<b>52</b>		
	7.1.	Primary Recommendations	52		
		7.1.1. Protection and Rehabilitation of the Freshwater Coastal Wetland	EEC52		
		7.1.2. Crown Road Reserve Crossing	53		
		7.1.3. Tree Protection During Clearing	53		
		7.1.4. Pre-Clearing Survey and Clearing Monitoring	53		
		7.1.5. Hollow-bearing Tree Felling and Animal Welfare Protocol	54		
		7.1.6. Replacement Nest Boxes	55		
		7.1.7. Erosion and Sediment Control	55		
	7.2.	Secondary Recommendations	55		
		7.2.1. Specifications for Landscape Plantings	55		
		7.2.2. Artificial Lighting	56		
8.0	Seven Part Test Assessment				
	8.1.	General Overview	56		
		8.1.1. Entities to be assessed	56		
		8.1.2. Local Populations Occurrence	57		
	8.2.	Seven Part Test Assessment	58		
		8.2.1. Seven Part Test Structure	58		
		8.2.2. Seven Part Test Responses	58		



cc
66
66
66
67
67
70
71
72
81
107
110
111
10
11
12
24
35
40
13
25
31
37
41
42
43 44
44 47
50



Table 11: Definition of Local Population	57
Table 12: Contribution to Key Threatening Processes	65
Table 13: Koala habitat assessment	67
Table 14: Eligibility for Seven Part Test Assessment - Flora	83
Table 15: Threatened flora unlikely to occur	85
Table 16: Eligibility for Seven Part Test Assessment – Fauna	93
Table 17: Fauna species unlikely to occur	102
Table 18: Hollow-bearing tree data	110
Table 19: Preferred Koala browse species in the LGA	113
Table 20: Preferred Koala browse species in the LGA	113

# **List of Photos**

Photo 1: Area of disturbed open woodland in the north of the site.	18
Photo 2: Subtropical Coastal Floodplain Forest EEC in the eastern road reserve.	20
Photo 3: Subtropical Coastal Floodplain Forest EEC in the south of the study area	a. 20
Photo 4: Freshwater Wetland EEC in the northeast of the site	23
Photo 5: Hollow-bearing tree in paddock	36
Photo 6: Hollow-bearing tree with old sap incisions in remnant forest	36



# **Executive Summary**

The study site is approximately 16.78ha in area and is located on Blackhead Road west of Tallwoods Village, near Hallidays Point. Blackhead Road runs to the south of the site and the Tallwoods estate entrance and golf course dams are located approximately 400m to the east. To the north, lies the western arm of the Tallwoods estate with access to the site gained from The Pulpit Rd. The remainder of the local landscape is largely cleared rural to rural-residential land, with a large body of forest to the northwest comprising the nearest locally significant body of habitat.

The proposal is to seek rezoning to allow a future residential development over the entire site, and as only a generic concept layout has been provided, it has been assumed that all vegetation outside the nominated drainage reserves on the property will be removed. This will result in the removal of approximately 2.4ha of disturbed woodland as well as the pastoral grassland on site.

The site's limited remaining forest vegetation simply consists of modified dry sclerophyll open forest dominated by Tallowwood, Forest Red Gum, Grey Ironbark, Spotted Gum and Small-fruited Grey Gum. It was characterised by no understorey, with groundcover dominated by Blady Grass, Kangaroo Grass, White Clover and Fireweed. The remainder of the site is essentially improved pasture apart from waterlogged area in the northeast drainage line which was dominated by sedges and wetland plants; and 3 dams dominated by wetland plants. An undeveloped Crown road reserve adjoins the east, and contains a strip of intact dry sclerophyll forest, which probably reflects the pre-European vegetation types which may have occurred on site.

The small patch of remnant sedges and wetland plants above the dam in the northeast drainage was considered to be a low quality example of a derived *Freshwater Wetland on Coastal Floodplains* EEC. This area occurred on alluvial soils (according to 1:25 000 mapping), contained floristics which matched the Final Determination, and its extent would be within the 1:100 ARI (not mapped). This EEC appears to have been derived from the EEC – *Subtropical Floodplain Forest on Coastal Floodplains*, which occurs as two small patches in the study area: one in the Crown road reserve in the northeast drainage depression, and the other in the Blackhead Rd reserve to the south. The local occurrence of these EECs appears to be essentially restricted to the study area due to clearing, pastoralism and road construction on adjacent lands. It is recommended to retain the EEC on site, and protect it with vegetated buffers and appropriate stormwater management (latter will also benefit the off-site EECs).

A fauna survey was undertaken over the site and used a range of techniques fauna such as spotlighting, habitat assessment and scat searched. This resulted in the detection of a single threatened fauna species— the Grey-headed Flying Fox. Common woodland and fauna such as Magpies, Kookaburras and Rainbow Lorikeets were the main species detected, as expected given the habitat and its landscape context. A handful of mostly wide-ranging threatened species were also considered to have limited potential to at best use the site and/or the study area as a small part of their home range depending on factors such as season and lifecycle stage.

It is acknowledged that the proposed development will have the generic negative effect of removal of some potential foraging habitat, loss of 2 hollow-bearing trees (incrementally contributing to Key Threatening Processes), and reduced carrying capacity. However, in context of the ecology of the known



and potentially occurring threatened species, and the site and study area's limitations: the proposal is not considered likely to have an impact of sufficient order of magnitude to place a local population at risk of extinction, provided the local occurrence of the EECs is retained.

Hence no referral to DotE or a Species Impact Statement is considered required.

## 1.0 Introduction

Biodiversity Australia Pty Ltd Trading as Naturecall Environmental (hereafter referred to as 'Naturecall') was requested by Coastplan Group Pty Ltd on behalf of the proponent to undertake the required ecological and statutory assessments for a proposed residential development on Blackhead Rd, Halliday's Point. This will form part of a planning proposal for a rezoning application that will be submitted to Greater Taree City Council (GTCC) to allow future residential development of the site.

The impact assessment for this development proposal has been undertaken in accordance with Section 5A of the *Environmental Planning and Assessment Act 1979*, as amended by the *Threatened Species Conservation (TSCA) Act 1995* which in turn has been amended by the *Threatened Species Conservation Legislation Amendments Act 2002* (Seven Part Test for Significance); NSW SEPP 44-Koala Habitat Protection (SEPP 44 assessment); and the Commonwealth *Environment Protection and Biodiversity Conservation* (EPBCA) *Act 1999* - Matters of National Environmental Significance. The objective of this assessment was to demonstrate that rezoning to allow residential development can be achieved with these statutory provisions.

The survey and assessment was performed in consideration of the draft *Threatened Species Survey* and Assessment – Guidelines for Developments and Activities (DEC 2004), and the *Threatened Species* Assessment Guidelines – Assessment of Significance (DECC 2007). The assessment has also been undertaken in accordance with the Ecological Consultants Association of NSW – Code of Ethics (2002) available at www.ecansw.org.au.

# 2.0 Background Information

## 2.1. Key Definitions

The **study site** is defined as Lot 612 DP1160096 which is the land subject to the proposed future development, and is approximately 16.8ha in area.

The **study area** is generally defined as land within 100m of the study site (approximate extent of detectable influence of most indirect impacts eg edge effects). The locality is defined as land within 10km radius of the site. These definitions are in line with DECC (2007).



## 2.2. Location of the Study Site

The site located on Blackhead Road, approximately 4.2km west of Halliday's Point (see Figure 1). It occurs directly south of the western section of the Tallwoods Village, a larger developing residential estate (approximately 150ha) which comprises a golf course and club encircled by Tallwoods estate.

Blackhead Rd serves as the southern border to the site.

## 2.3. Development Proposal

The proponent has engaged Coastplan to prepare a planning proposal to allow rezoning of the land to allow a future residential development. A preliminary concept have been provided for this assessment, and is shown in Figure 2.

This plan is conceptual only, and can be modified to have regard for various constraints (Mr Gavin Maberly-Smith, pers. comm.), but the general extent and orientation is expected to be similar to that proposed.

# 2.4. Soils, Topography and Geology

The site falls over a low ridgeline running roughly north-south, with an elevation of 30m along the northwestern boundary, falling to 10m in the southeastern boundary. The upper limits of three drainage depressions occur on site – one on the southern end, one in the west-northwest, and one in the northeast. All three have had a small dam (<10m wide) constructed within them near the boundary fence. These do not have defined channels on site, hence are considered open drainage depressions.

As shown in Figure 3, the southern and northeastern drainage depressions contains areas mapped as alluvial formations described as 'high-level terrace' and 'valley fill'. These formations are reportedly comprised of silt, gravel, clay and fluvial sand, and are elevated well above the nearest active alluvial plain formations to the south associated with Darawank Creek and Frogalla Swamp (Troedson & Hashimoto 2008). Soils encountered throughout the site consist of grey silty-clay loams. Surface rocks were found to be generally scarce and no rock outcrops were observed.

## 2.5. Landuse and Disturbance History

The subject land has clearly been long mostly cleared and converted to beef cattle grazing on improved pastures, and is currently maintained for this use. Remnant native vegetation is limited to two main clumps of regrowth forest, some scattered paddock trees, and some remnant wetland vegetation in the northeast drainage depression. Regeneration is minimal due to cattle grazing and routine maintenance.

The vegetation in the forested road reserve was also noted to be predominantly even-aged regrowth with limited mature trees. Habitat here is subject to the extremes of edge effects due to its extremely high edge to volume ratio.



Figure 1: Site location

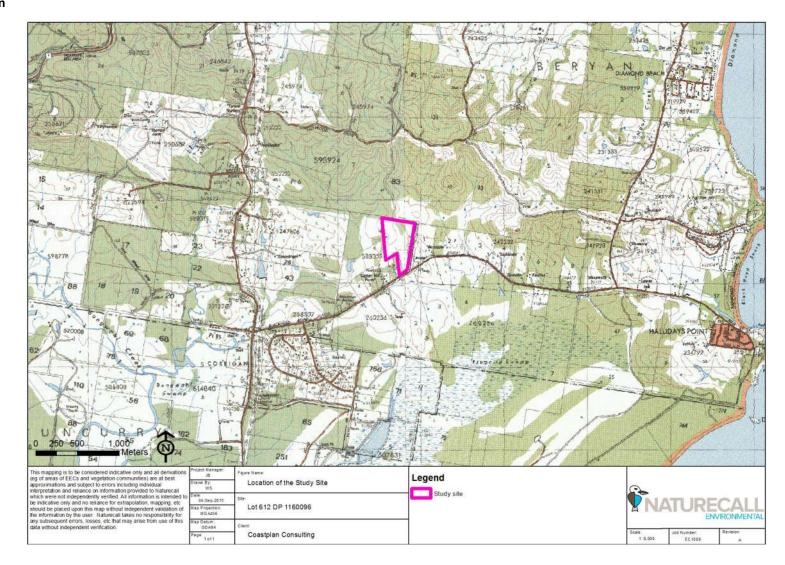




Figure 2: Concept development layout

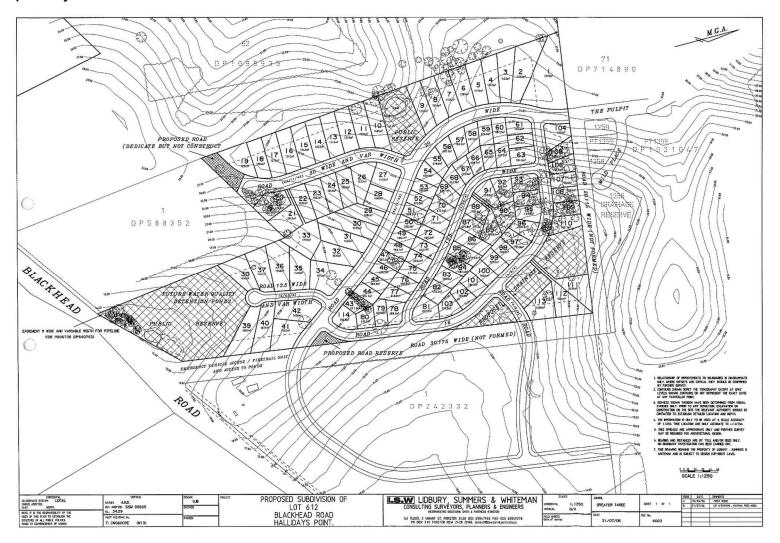
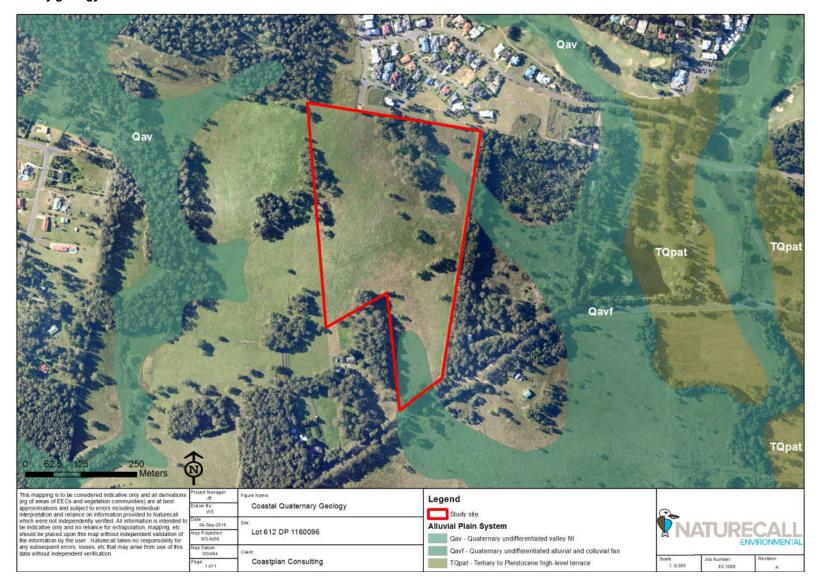




Figure 3: Coastal quaternary geology





## 2.6. Adjacent Developments and Activities

In the wider study area, historic disturbances such as logging and agriculture and more recently, clearing associated with the Tallwoods Village and golf course have resulted in fragmentation, simplification of species and structural diversity, reduction of potential fauna habitat, weed invasion and increased pressure from predation by dogs and cats.

The site adjoins the western side of Tallwoods village to the north, and will form a southwest extension if residential development is approved. A large lot development occurs approximately 500m to the west. Mostly cleared rural properties occur on adjoining land to the south, west and immediately east.

Beyond here, the local landscape consists of a mosaic of rural-residential areas, partially cleared rural properties, and native forest on private land and Mid Coast Water holdings. Frogalla Swamp and Darawank Nature Reserve occur to the south, and extensive forest (evidencing intensive logging) contained within Kiwarrak State Forest, Talawahl Nature Reserve and Khappinghat Nature Reserve occurs further to the north and northwest

# 3.0 Survey Methods

## **3.1.** Flora

Previous survey has been undertaken by Travers Bushfire and Ecology (2014), hence the flora survey was limited to:

- Review of potential occurrence of any Endangered Ecological Communities
- Searches for threatened species.

### 3.1.1. Known Threatened Flora Records

A search of the OEH Atlas of Wildlife (OEH 2015) indicated that 5 threatened species occur within 10km of the site. These are shown in the following table.

Table 1: Threatened Flora recorded species in the locality

Common Name	Species	Legal Status	Distance from Study Site/General Location
Dwarf Heath Casuarina	Allocasuarina defungens	E-TSCA, E-EPBCA	Nabiac sand plains, Aerodrome Road, Khappinghat Creek area
Trailing Woodruff	Asperula asthenes	V-TSCA, V-EPBCA	Darawank, Frogalla Swamp
White-Flowered Wax Plant	Cynanchum elegans	E-TSCA, E-EPBCA	Saltwater Reserve, Black Head
Noah's False Chickweed	Lindernia alsinoides	E-TSCA	Failford, Wallamba River
Rainforest Cassia	Senna acclinis	E-TSCA	Red Head, Hallidays Point, Black Head,



## 3.1.2. Survey Methods

The flora survey essentially routinely consists of two components:

- Identification, mapping and condition assessment of any Endangered Ecological Communities listed under the Threatened Species Conservation Act 1995 (TSC Act), and Environment Protection and Biodiversity Conservation Act 1999 (EPBC Act).
- Searches for and (if found) mapping of threatened species listed under the Threatened Species
  Conservation Act 1995 (TSCA), and Environment Protection and Biodiversity Conservation Act
  1999 (EPBCA).

## 3.1.2.1. Vegetation Communities

## **Species Identification:**

Species identification was made with the assistance of PlantNET, GTCC (2007), Bale (1993), Beadle (1982), Harden (1990, 91, 92, 93, 2000), Williams and Harden (1984), Williams and Harden (1980), Robinson (1994), and Brooker and Kleinig (1999). Plant species were identified to species or subspecies level and nomenclature conforms to that currently recognized by the Royal Botanic Gardens and follows Harden and PlantNET for changes since Harden (1990-1992, 2000).

### **Conservation Status Assessment:**

Identification of possible Threatened Ecological Communities (TECs) was based on the data collected by the survey and review of the relevant listings on the OEH website (<a href="www.environment.nsw.gov.au">www.environment.nsw.gov.au</a>) and Department of Environment – MNES SPRAT website (DoE 2014a)

## 3.1.2.2. Threatened Flora

### Searches:

Searches for the locally recorded threatened flora recorded in the LGA and regionally (OEH 2015a, DoE 2015b) in similar habitats to those occurring on the site (see Appendix 1), were carried out over the survey period.

The site was intensively searched over one day by two ecologists, consisting of undertaking random meanders and targeted habitat searches over the entire site.

### **Potential Occurrence Assessment:**

Potential occurrence assessment of threatened flora species is provided in Appendix 1. This section assesses all considered threatened species listed under the TSCA 1995 and EPBCA 1999 for their potential to occur on site based on the following factors (DEC 2004, Forest Fauna Surveys 1997, DECC 2007):

- Presence/absence of suitable habitat.
- Condition and disturbance history of habitat.
- Local and regional records.



- Location of site within known distribution of the species.
- Connectivity with habitat where species is known to occur.

## 3.2. Fauna

## 3.2.1. Survey Methods

All field surveying was conducted as per the conditions of the consultant's Animal Research Authority and Section 120 Scientific License.

## 3.2.1.1. Habitat Evaluation and Fauna Survey Methodology

The site was surveyed to determine the available potential habitats, and the support value of these habitats for threatened species. Habitats were defined according to parameters such as:

- Structural and floristic characteristics of the vegetation e.g. understorey type and development, crown depth, groundcover density, etc.
- Degree and extent of disturbance e.g. fire, logging, weed invasion, modification to structure and diversity, etc.
- Soil type and suitability e.g. for digging and burrowing.
- Presence of water in any form e.g. dams, creeks, drainage lines, soaks.
- Size and abundance of hollows and fallen timber.
- Availability of shelter e.g. rocks, logs, hollows, undergrowth.
- Wildlife corridors, refuges and proximate habitat types.
- Presence of mistletoe, nectar, gum, seed, sap, etc. sources.

Species identification was assisted by Morcombe and Stewart (2010), Pizzey and Knight (2003), Tyler and Knight (2009), Wilson and Knowles (1992), Strahan (2008), Triggs (1996), Robinson (1996), Swan *et al* (2004) and Schodde and Tideman (1990).

## 3.2.1.2. Spotlighting and Stag Watching

Spotlighting was conducted for 1 hour by 2 ecologists for 1 night. This was more than sufficient to completely cover the small site and the adjacent Crown Road reserve, inspect the crown of every tree on site, and minimise disturbance to surrounding residents caused by barking dogs. The procedure involved walking with a hand held 50 watt spotlight over the site, targeting the trunks and branches of canopy trees and understorey.

Stag watching involved observing hollow-bearing trees on dusk with binoculars to watch for signs of fauna emerging from the hollows. Only one tree per night was watched and this was conducted for a total of 0.75 hours by 2 ecologists for 1 night giving a total of 1.5 hours spent on the activity during the survey. Stag watching coincided with call playback surveys on and after dusk.

Conditions varied from clear to partially overcast. Wind was very light to placid.



## 3.2.1.3. Diurnal Bird Survey

Birds were generally surveyed by detecting calls and searching by binoculars during area searches over the whole site and actively listening/searching for birds. A total of 5 hours was spent on this activity. Birds were also surveyed opportunistically during other activities eg flora survey and spotlighting.

This information provided short-term data on bird occurrences in the area for the particular season (DEC 2004).

## 3.2.1.4. Herpetofauna and Secondary Evidence Searches

Physical habitat searches of the site were undertaken each day during the survey in early January. Survey involved:

- Lifting up of debris to search for reptiles and frogs.
- Inspection of dense vegetation for bird nests.
- Raking of leaf litter for frogs and reptiles.
- Observation of likely basking sites (ie reptiles and frogs).
- Searches for scats, tracks, digging and scratches (eg Koala, gliders, etc) over the site.
- Searches for scats, owl regurgitation pellets and guano deposits under every tree.
- Census and binocular inspection of tree hollows within the study area for signs of use eg worn edges.

A total of 4hrs was specifically spent on general habitat searches by two ecologists.

### **3.2.1.5.** Koala Survey

Survey for Koalas over the site consisted of diurnal searches, scat surveys as per the Spot Assessment Technique (SAT) and spotlighting for 1 night. This is detailed further in Appendix 4.

## 3.2.1.6. Habitat Tree Survey

All hollow-bearing trees on site were located and recorded using an Ipad with GIS Kit Pro (Garafa Inc). Each tree was quantified (number of hollows, location in tree and aperture diameter),

This collated information is provided in Appendix 3 and location is shown in Figure 6.

## 3.3. Survey Limitations

## 3.3.1. Flora

The study site was intensively traversed by foot during specific flora surveys and during other survey activities during the survey period. The survey was undertaken in spring when many plants are in a high growth or flowering phase. This, and the extremely high accessibility of the site and limited diversity, resulted in a very high detection rate of plants present.



Regardless, any short-term survey will only provide a list of plants detected during a brief interval of time (DEC 2004). The total species list of an area is usually much greater than can be detected in such a short time and it can be influenced by factors such as: size of the property, fire history, time since disturbance, flowering season (particularly orchids), and presence of reproductive material (DEC 2004).

## 3.3.2. Fauna

Fauna detectability is limited by seasonal, behavioural or lifecycle characteristics of each species, and even by habitat variations (e.g. flowering periods), which can occur within a year, between years, decades, etc (DEC 2004).

The site was only subject to a field survey over 1 day, however has been previously surveyed by Travers Bushfire & Ecology (2004, 2104) over a collectively longer period. This thus provides a range of seasons and weather conditions over which the site has been surveyed.

To counter these limitations, qualitative and quantitative habitat evaluation was used as well as a suite of standard ecological field survey techniques to assess the site's significance to threatened species. Habitat evaluation conservatively assesses the potential occurrence of threatened species based on potentially suitable habitat and local records, providing a prediction of the likelihood of a particular threatened species occurring in the study area (DEC 2004, DECC 2007, Forest Fauna Surveys 1997). It relies on the ecologist's knowledge, literature review and observation skills, and hence any assessment must be objective and justified.

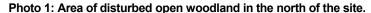
# 4.0 Survey Results

## 4.1. Overview of Site Vegetation Communities

The vegetation on site predominantly consists of two main patches of regrowth dry sclerophyll forest with scattered paddock trees over introduced pasture. These remnants are highly modified due to grazing as demonstrated in photo 1.

The northeast drainage depression above the dam contains the vestigial remnants of what was probably swamp forest ie common sedges and herbs. The 3 dams in each of the drainage depression also contains wetland vegetation in these artificial habitats which may have colonised from former on-site populations, or more likely introduced via waterfowl.







# 4.2. Threatened Ecological Communities and Populations

## 4.2.1. Study Area EECs

As summarised below, the study area contains areas of vegetation that appears likely to be qualify as an Endangered Ecological Community (EEC) listed under the TSCA 1995:

### 4.2.1.1. Site Evaluation - Subtropical Coastal Floodplain Forest EEC

## **Final Determination Listing Criteria**

"Subtropical Coastal Floodplain Forest of the NSW North Coast bioregion" is a characteristic ecological community associated with clay-loams and sandy loams, on periodically inundated alluvial flats, drainage lines and river terraces associated with coastal floodplains. Subtropical Coastal Floodplain Forest (SCFF) generally occurs below 50 m, but may occur on localised river flats up to 250 m elevation in the NSW North Coast bioregion. While the composition of the SCFF tree stratum varies considerably, the most widespread and abundant dominant canopy trees include Eucalyptus tereticornis, E. siderophloia, Corymbia intermedia, and Lophostemon suaveolens (latter only north of the Macleay floodplain).

### a) Geomorphological Criteria:

Figure 3 shows that at the 1:25 000 scale, the southern and northeastern drainage depressions are mapped as containing alluvial soil landscapes (Troedson *et al* 2008). On-site soil tests have not been undertaken to verify this mapping (eg these soils could be colluvial), or that these soils dominate the root zone and hence influence the supporting vegetation. Hence in the absence of this site-specific



information, the Precautionary Principle applies and it is assumed that the soil horizon is dominated by alluvial soils.

Hence this key criterion is considered satisfied for these two areas.

#### b) Floristic Criteria:

There are two areas within the study area which have the floristic characteristics of the *Subtropical Coastal Floodplain of the NSW North Coast* EEC. These areas occur immediately outside the eastern site boundary directly east of the dam in the northeast drainage line, and immediately south of the site's southern boundary.

The assemblage of flora species which appear to occur on the alluvial soil landscape in these areas is considered to readily meet the floristic criteria of this EEC as listed under the Final Determination (see floristic list in Appendix 2). This includes dominance by the canopy/understorey species *Eucalyptus tereticornis* and *Corymbia intermedia*; along with understorey and groundcover species such as *Callistemon saligna*, *Breynia oblongifolia*, *Entolasia marginata*, *Echinopogon caespitosus*, *Notelaea longifolia* and *Lomandra longifolia*.

#### c) Conclusion:

Based on legal precedents and the Precautionary Principle (CBD Prestige Holdings Pty Ltd v Lake Macquarie City Council [2005] NSWLEC 367, Gales Holdings Pty Limited v Tweed Shire Council [2008] NSWLEC 209, Motorplex (Australia) Pty Limited v Port Stephens Council [2007] NSWLEC 74, NSWSC 2004a), the open forest occurring on the outside of the eastern and southern site boundaries of the site on alluvial soils qualifies as part of the "Subtropical Coastal Floodplain Forest of the NSW North Coast, Sydney Basin and South East Corner bioregions EEC" as it matches the key floristic descriptors, soil type, habitat and ecological process indicators described by the NSW Scientific Committee's Final Determination (NSWSC 2004a).

This EEC is in poor condition however as a result of historical clearing, road construction and current agricultural practices. This has resulted in high edge effects and weed invasion of the understorey and groundcover



Photo 2: Subtropical Coastal Floodplain Forest EEC in the eastern road reserve.



Photo 3: Subtropical Coastal Floodplain Forest EEC in the south of the study area.





#### 4.2.1.2. Freshwater Wetlands on Coastal Floodplains of the NSW North Coast

#### **Final Determination Listing Criteria**

"Freshwater Wetlands on Coastal Floodplains of the NSW North Coast, Sydney Basin and South East Corner bioregions" has been listed as an Endangered Ecological Community under the TSC Act 2004. This EEC is associated with periodic or semi-permanent inundation by freshwater, (including areas with minor saline influence). They typically occur on silts, muds or humic loams in depressions, flats, drainage lines, backswamps, lagoons and lakes associated with coastal floodplains ie habitats where flooding is periodic and standing fresh water persists for at least part of the year in most years. Freshwater Wetlands on Coastal Floodplains (FWCF) generally occur below 20m elevations, and the structure of the community varies from sedgelands and reedlands to herbfields. Woody species of plants are generally scarce. The structure and composition of the community varies both spatially and temporally depending on the water regime (Yen and Myerscough 1989, Boulton and Brock 1999).

#### a) Geomorphological and Habitat Criteria:

Figure 4 shows that at the 1:25 000 scale, the southern and northeastern drainage depressions are mapped as containing alluvial soil landscapes (Troedson *et al* 2008). On-site soil tests have not been undertaken to verify this mapping (eg the soils could be colluvial), or that these soils dominate the root zone. Hence in the absence of this site-specific information, the Precautionary Principle applies and it is assumed that the soil horizon is dominated by alluvial soils. The Final Determination also states that this EEC generally occurs below 20m elevation and in depressions: both criteria are met on site in these areas mapped as containing alluvial soils.

Dams occur on both drainage depressions mapped to contain alluvial soils. These have artificially created permanent water conditions. These do not form part of the EEC habitat as the Final Determination states "artificial wetlands created on previously dry land specifically for purposes such as sewerage treatment, stormwater management, and farm production, are not regarded as part of the community" (NSWSC 2004a). Dr David Keith, whose paper led to the Final Determinations for these EECs, confirmed via email that artificial dams on floodplains were encapsulated within this exclusion (Dr David Keith, pers. comm.).

#### b) Floristic Criteria:

The two dams in the foot of the on-site extent of the drainage depressions contain vegetation indicative of this EEC, but their habitat is excluded from the Final Determination. Hence the dam vegetation are not examples of this EEC.

The vegetation in the remainder of the drainage depressions have both been highly modified by pasture improvement, with native species completely displaced in the southern drainage line. Outside the dam, this area was also noted to be dry and hence not subject to waterlogging and hence conditions conducive to supporting vegetation indicative of this EEC. Hence ecological processes defining this EEC are considered ineffective, and no viable seedbank is likely to be present. The EEC is thus considered extinct site in this area.

Conversely, above the dam in the northeast drainage is a localised area of highly waterlogged soil. The site visit occurred after a relatively prolonged dry period (as indicated by low water levels in the dams),



yet this area was boggy. The soils were noted to be muddy, and while pasture species were co-dominant, several indicative wetland species (eg *Carex appressa Ludwigia peploides, Persicaria lapathifolia, Persicaria strigosa, Philydrum lanuginosum,* and *Ranunculus inundatus*) listed in the Final Determination were present in localised abundance in this area. Given wide ranges in hydrological conditions are typical of Australian wetlands (as acknowledged in the Final Determination), the species assemblage of both native and pasture species here is expected to vary with conditions, hence actual diversity could vary. Legal precedents have also clarified that to qualify as an EEC, a given area does not have to contain a threshold proportion of the species listed: it needs only to demonstrate the underlying processes are active and that a viable seedbank is present (eg *Dazdon Pty Ltd v Ku-ring-gai Council [2009] NSWLEC 1147, Murlan Consulting Pty Limited v Ku-ring-gai Council [2007] NSWLEC 374*). This area is thus considered to be a degraded example of this EEC, subject to confirmation of soil geomorphological origins.

This area of EEC is probably the vestigial remnants of the original occurrence of the EEC – Subtropical Coastal Floodplain Forest, prior to clearing. This is evidenced by the dominance of several ground layer species in both EECs on site and in the study area; and that the Final Determinations accounts for such derivations.

### c) Conclusion:

Based on legal precedents and the Precautionary Principle (CBD Prestige Holdings Pty Ltd v Lake Macquarie City Council [2005] NSWLEC 367, Gales Holdings Pty Limited v Tweed Shire Council [2008] NSWLEC 209, Motorplex (Australia) Pty Limited v Port Stephens Council [2007] NSWLEC 74, NSWSC 2004a), a localised area above the dam in the northeast drainage depression qualifies as part of the "Freshwater Wetlands on Coastal Floodplains of the NSW North Coast, Sydney Basin and South East Corner bioregions", as it matches the key floristic descriptors, soil type, habitat and ecological process indicators described by the NSW Scientific Committee's Final Determination (NSWSC 2004a)

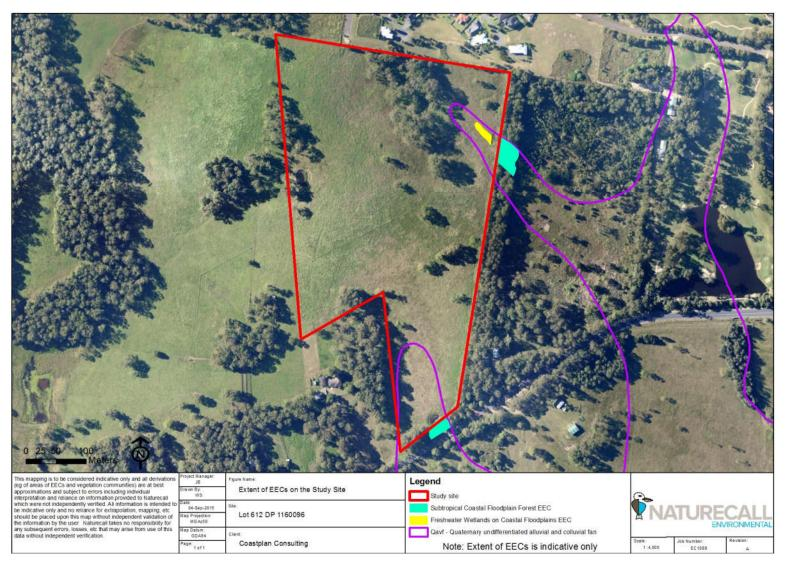


Photo 4: Freshwater Wetland EEC in the northeast of the site





Figure 4: EEC locations on site





## **4.2.2.** Other listed TECs and Endangered Populations

The following table reviews other TSCA and EPBCA listed TECs and Endangered Populations for occurrence:

Table 2: Review of TECs and Endangered Populations

Act	Literature Review	Significance
TSC Act	"River-flat Eucalypt Forest on Coastal Floodplains of the NSW North Coast, Sydney Basin and South East Corner bioregions" is an EEC associated with silts, clay-loams and sandy loams on periodically inundated alluvial flats, drainage lines and river terraces associated with coastal floodplains. River-flat Eucalypt Forest on Coastal Floodplains (RfEF) generally occurs below 50m elevations, but may occur on localised river flats up to 250m above sea level. In the North Coast, the most widespread and abundant dominant trees include Eucalyptus tereticornis, E. amplifolia, Angophora floribunda, A. subvelutina, E. saligna and E. grandis	Vegetation meeting the floristic and geomorphological criteria of this EEC does not occur on the site or in the study area.
TSC Act	"Swamp Sclerophyll Forest on Coastal Floodplains of the NSW North Coast, Sydney Basin and South East Corner bioregions" is a characteristic ecological community listed as Endangered under the TSC Act 2004. This EEC is associated with humic clay loams and sandy loams, on waterlogged or periodically inundated alluvial flats and drainage lines associated with coastal floodplains. Swamp Sclerophyll Forest on Coastal Floodplains (SSFCF) generally occurs below 20 m (though sometimes up to 50 m) elevation, often on small floodplains or where the larger floodplains adjoin lithic substrates or coastal sand plains. The structure of the community is typically open forest (but may be reduced to scattered trees via disturbance), and in some areas the tree stratum is low and dense ie a scrub. The community also includes some areas of fernland and tall reedland or sedgeland where trees are very sparse or absent. The most widespread and abundant dominant trees include <i>Eucalyptus robusta</i> and <i>Melaleuca quinquenervia</i> .	Vegetation meeting the floristic and geomorphological criteria of this EEC does not occur on the site or in the study area



Act	Literature Review	Significance
TSC Act	"Swamp Oak Floodplain Forest of the NSW North Coast, Sydney Basin and South East Corner bioregions" is an EEC associated with grey-black clay-loams and sandy loams, where the groundwater is saline or sub-saline, on waterlogged or periodically inundated flats, drainage lines, lake margins and estuarine fringes associated with coastal floodplains. Swamp Oak Floodplain Forest (SOFF) generally occurs below 20 m (rarely above 10 m) elevation. The structure of the community may vary from open forests to low woodlands, scrubs or reedlands with scattered trees. SOFF has a dense to sparse tree layer in which Swamp Oak (Casuarina glauca) is the dominant species. Other trees including Acmena smithii, Glochidion spp. and Melaleuca spp. may be present as subordinate species. The understorey is characterised by frequent occurrences of vines ie Parsonsia straminea, Geitonoplesium cymosum and Stephania japonica var. discolor, a sparse cover of shrubs, and a continuous groundcover of forbs, sedges, grasses and leaf litter.	Vegetation meeting the floristic and geomorphological criteria of this EEC does not occur on the site or in the study area.
TSC Act	"Lowland Rainforest on Floodplains on the NSW North Coast Bioregion" generally occupies riverine corridors and alluvial flats with rich, moist silts often in sub-catchments dominated by basic volcanic substrates. Small, scattered remnants remain on the floodplains of the Tweed, Richmond, Clarence, Bellinger, Macleay, Hastings, Manning, and Hunter Rivers. In its natural state, this community supports a rich diversity of flora and fauna. Tree species often present include Figs, (Ficus spp.), Palms (Archontophoenix cunninghamiana, Livistona australis), Lilly Pilly's (Syzygium spp.) and vines (Cissus spp., Pandorea pandorana, Flagellaria indica).	Vegetation meeting the floristic and geomorphological criteria of this EEC does not occur on the site or in the study area.
TSC Act	"Lowland Rainforest in the NSW North Coast and Sydney Basin Bioregion" has been listed as an Endangered Ecological Community since December 2006 on Schedule 1 – Part 3 of the TSC Act 1995. Lowland Rainforest, in a relatively undisturbed state, has a closed canopy, characterised by a high diversity of trees whose leaves may be mesophyllous and encompass a wide variety of shapes and sizes. Typically, the trees form three major strata: emergents, canopy and sub-canopy which, combined with variations in crown shapes and sizes, give the canopy an irregular appearance (Floyd 1990). The trees are taxonomically diverse at the genus and family levels, and some may have buttressed roots. A range of plant growth forms are present in Lowland Rainforest, including palms, vines and vascular epiphytes. Scattered eucalypt emergents may occasionally be present. In disturbed stands the canopy continuity may be broken, or the canopy may be smothered by exotic vines.	Vegetation meeting the floristic criteria of this EEC does not occur on the site or in the study area.



(	9
	7
L	7

Act	Literature Review	Significance
EPBC Act	"Lowland Rainforest of Subtropical Australia" is found from Maryborough to the Hunter. Predominantly occurs on basalt and alluvial soils, or enriched rhyolitic and metasediments. Generally occurs <300m above sea level but may occur >300m on north-facing slopes, and only in areas with annual rainfall >1300mm. May intergrade with Littoral Rainforest and Coastal Vine Thickets but usually occurs >2km from ocean. Typically tall (20-30m) closed forest often with multiple tree layers dominated by diversity of rainforest species with emergent non-rainforest species constituting <30%. Emergents are typically figs, Hoop Pine and Brushbox.	Vegetation meeting the floristic criteria of this EEC does not occur on the site or in the study area.
TSC Act	"Littoral Rainforest in the NSW North Coast, Sydney Basin and South East Corner Bioregions" is typically a closed forest, the structure and composition of which is strongly influenced by its proximity to the ocean. The plant species of this community are predominantly rainforest species while emergent Eucalypts or Lophostemons are present in some stands. This community grows only in coastal areas within maritime influence on sand dunes and soil derived from underlying rocks.	Vegetation meeting the floristic and geomorphological criteria of this EEC does not occur on the site or in the study area.
EPBC Act	"Littoral Rainforest and Coastal Vine Thickets of Eastern Australia" is a Critically Endangered Ecological Community listed under the EPBC Act 1999, which is generally identical to the TSC Act listing.	Vegetation meeting the floristic and geomorphological criteria of this EEC does not occur on the site or in the study area.
TSC Act	A localised population of a distinctive variation of <i>Glycine clandestina</i> , identified as <i>Glycine</i> sp. "Scotts Head", has been listed as an Endangered Population. This population is restricted to part of the headland complex at Scotts Head.	The site is well beyond the range of this population.
TSC Act	"Coastal Saltmarsh in the NSW North Coast, Sydney Basin and South East Corner Bioregion" has been listed as an Endangered Ecological Community under the TSC Act 1995. Coastal Saltmarsh is the ecological community occurring in the intertidal zone on the shores of estuaries and lagoons along the NSW coast. Characteristic species include: Baumea juncea, Juncus kraussii, Sarcocornia quinqueflora, Sporobolus virginicus, Triglochin striata, Isolepis nodosa, Samolus repens, Selliera radicans, Suaeda australis, Zoysia macrantha.	Vegetation meeting the floristic and geomorphological criteria of this EEC does not occur on the site or in the study area.



Act	Literature Review	Significance
TSC Act	"White Box Yellow Box Blakely's Red Gum Woodland" is an EEC predicted to occur in Macksville, Dorrigo, Grafton, Kempsey, Korogoro Part, Nambucca, Coffs Harbour and Bare Part Atlas of Wildlife databases. This community is generally restricted to the tablelands and western slopes.	The site does not meet the floristic requirements of this EEC, hence it does not occur.
	"Hunter Lowland Red Gum Forest in the Sydney Basin and North Coast Bioregions" is an EEC found on gentle slopes arising from depressions and drainage flats on Permian sediments of the Hunter Valley floor in the Sydney Basin and NSW North Coast Bioregions.	The site vegetation does not meet the floristic criteria of this EEC and is located well beyond the range of this EEC.
TSC Act	The "Population of Eucalyptus seeana in the Greater Taree Local Government Area" has been listed as an Endangered Population.	E. seeana does not occur on the site, and there are no records within 10km of the site.
TSC Act	"White Gum Moist Forest in the NSW North Coast Bioregion" is an ECC characteristically dominated by White Gum (Eucalyptus dunnii) either in pure stands or with E. saligna, E. microcorys and/or Lophostemon confertus (NSWSC 2008a). White Gum Moist Forest typically occurs on the escarpment slopes and foothills of the north-east NSW, most commonly between 400 and 650 m elevation, where mean annual rainfall exceeds approximately 1000 mm and has a summer maximum (DECC 2007) on fertile soils. It is currently known from the local government areas of Clarence Valley, Coffs Harbour, Kyogle and Tenterfield.	White Gum does not occur on the site, thus the EEC does not occur.
TSC Act	"Hunter Valley Vine Thicket in the NSW North Coast and Sydney Basin Bioregions" is a Critically Endangered Ecological Community (CEEC). This CEEC occurs on Carboniferous sediments (often on limestone) mainly on rocky slopes. The community typically forms a low closed forest dominated by low trees, shrubs and vines. The canopy is dominated by both varieties of Elaeodendron australe (Red Olive Plum), Geijera parviflora (Wilga), Notelaea microcarpa var. microcarpa (Native olive), and Alectryon oleifolius subsp. elongatus (Western Rosewood). Emergent eucalypts are common and include Eucalyptus albens (White Box), E. dawsonii (Slaty Box), and E. crebra (Narrowleaved Ironbark). Hunter Valley Vine Thicket has been recorded from the local government areas of Muswellbrook, Singleton, and Upper Hunter (NSWSC 2007b).	This community does not occur on the site which is located outside the prescribed range, thus the EEC does not occur.



(	9
	7
	/
L	7

Act	Literature Review	Significance
TSC Act	"Lower Hunter Valley Dry Rainforest in the Sydney Basin and NSW North Coast Bioregions" is an EEC which occurs on Carboniferous sediments of the Barrington footslopes along the northern rim of the Hunter Valley Floor, where it occupies gullies and steep hill slopes with south facing aspects. The community usually forms a closed forest 15-20m high with emergent trees 20-30m high. Vines are abundant and there is a dense shrub and ground layer (NSWSC 2007c).	This community does not occur on the site which is located outside the prescribed range, thus the EEC does not occur.
TSC Act	"Themeda grassland on seacliffs and coastal headlands in the NSW North Coast, Sydney Basin and South East Corner Bioregions" is an that belongs to the Maritime Grasslands vegetation class of Keith (2004) and its structure is typically closed tussock grassland, but may be open shrubland or open heath with a grassy matrix between the shrubs.	Vegetation meeting the floristic and geomorphological criteria of this EEC does not occur on the site or in the study area.
TSC Act	"Carex Sedgelands of the New England Tableland, Nandewar, Brigalow Belt South and NSW North Coast Bioregions" is a preliminarily listed EEC in marshy regions dominated by sedges, grasses and semi-aquatic herbs. The species dominants are Carex appressa, Stellaria angustifolia, Scirpus polystachyus, Carex gaudichaudiana, Carex sp. Bendemeer, Carex tereticaulis and Isachne globosa, either as single species or in combinations. Other common species include Geranium solanderi var. solanderi, Haloragis heterophylla, Lythrum salicaria, Epilobium billardierianum subsp. hydrophilum and Persicaria hydropiper (Hunter and Bell 2009).	Vegetation meeting the floristic and location criteria of this EEC does not occur on site or in the study area.
TSC Act	'Hunter Floodplain Red Gum Woodland in the NSW North Coast and Sydney Basin Bioregions' is an EEC that generally occurs on floodplains and on floodplains and associated floodplain rises along the Hunter River and tributaries.	This community does not occur on the site or in the study area, which is located outside the prescribed range, thus the EEC does not occur.
TSC Act	'Coastal Cypress Pine Forest in the NSW North Coast Bioregion' is a distinctive vegetation community dominated by Coastal Cypress Pine (Callitris columellaris) and is typically found on coastal sand plains, north from the Angourie area on the far north coast of NSW.	The site/study area is far beyond the known range of this EEC and the Coastal Pine does not occur, thus the EEC does not occur.



## 4.3. Threatened Flora

## 4.3.1. Result of Threatened Flora Survey

No threatened plants were recorded on the study site during the survey.

#### 4.3.2. Potential Occurrence Assessment

Searches of relevant literature and databases (OEH 2015a) found records of 5 threatened flora species in the locality. This and other species recorded in the region and/or in broadly similar habitats are reviewed for potential occurrence in Appendix 1.

In regards to potential occurrence of these and most threatened flora, it should be noted that threatened plants often occur in habitats with a precise mix of essential ecological requirements, and not randomly in the landscape or a broad structural form of vegetation (eg dry sclerophyll forest). Such essential requirements may be a complex nexus of position, soil type (which affects fertility, acidity, etc) and climate, but may also include specific (sometimes symbiotic) association with fungi and bacteria (eg Proteaceae), dispersal vectors (eg bats) and disturbance regimes eg *Acacia aprica* will not recruit without a suitable fire regime (Vallee *et al* 2004). Absence of such essential habitat variables or their modification (eg by disturbance such as frequent fire) can thus reduce or negate a site's potential for such plants to occur. These often poorly understood ecological factors are also a major contributor in the reason that many translocations of threatened plants fail (Vallee *et al* 2004).

A long history of disturbance within the study area (e.g. extensive clearing, underscrubbing, slashing, pastoralism etc.) has resulted in major habitat changes that may have effectively precluded threatened flora species from occurring due to competition, habitat changes, isolation, etc.

Given this and that no threatened flora species were detected during the survey or have been recorded in the Tallwoods estate by previous studies (eg Naturecall 2014, Travers 2014, 2004), it is considered highly unlikely that any such species would occur within the study area (see Appendix 1). Thus no threatened flora species are considered in the subsequent statutory assessments.



# 4.4. Fauna Survey Results

## 4.4.1. Habitat Evaluation

The following table summarises the results of the habitat evaluation survey:

**Table 3: Habitat Evaluation Summary** 

Habitat Attribute/Type	Site	Study Area	Potential Values to Threatened Species Occurrence
Groundcover	The site has been continuously grazed, hence current groundcover values are minimal.  Composition ranges from native to exotic dominated areas and grasses are most common.	The area around the study site mostly consists of similar groundcover values to the west.  East of the site there is a road reserve which was cleared approximately 20-30 years ago and has since been left to regenerate.  Ground cover in this area is mainly typical of dry sclerophyll forest, with sedges locally dominant in the section of the drainage depression which crosses it. This habitat overall offers some	On site: Nil Study area: Insufficient extent, isolation and edge effects displaces potential occurrence of threatened small terrestrials eg Common Planigale.
Leaf litter	Very shallow patchy layer of leaf litter throughout two small patches of remnant forest.	Some leaf litter found in the road reserve to the east but no significant depth.	On Site: Nil.  Study Area: Insufficient extent, isolation and edge effects displaces potential occurrence of threatened fauna which may use this habitat eg Three-toed Snake-toothed Skink.
Logs and debris	Only very small fallen timber with little habitat value ie no hollows.	Very limited – collected for firewood. No hollows.	On Site: Nil. Study Area: Nil



(	5
$\bigcap$	
Y	1

Habitat Attribute/Type	Site	Study Area	Potential Values to Threatened Species Occurrence
Hollows	Only 2 hollow-bearing trees containing small hollows were identified on the site (eg Photo 6). See table in Appendix 3 for details and Figure 5 for location on site.	Few small hollows occur in a few trees in the road reserve to the east of the study site as limited age.	On Site: Limited potential to provide some limited habitat value for threatened species such as Yangochiropteran bats and small arboreal mammals. However, competition with common and woodland species would be high and a key limitation.  Study Area: A small amount of marginal habitat exists for Yangochiropteran bat species and perhaps Squirrel Glider and Brushtailed Phascogale, however Insufficient extent, isolation and edge effects severely constrains potential occurrence.
Flowering canopy and understorey trees	A variety of myrtaceous tree species including Pink Bloodwood, Forest Red Gum, Tallowwood, Spotted Gum and Grey Ironbark, Several of these are winter-spring flowering, providing a diverse but still annually variable foraging resource for nectivorous bird species and arboreal mammals	A variety of myrtaceous tree species including Pink Bloodwood, Forest Red Gum, Tallowwood, Spotted Gum and Grey Ironbark. Weeping Bottlebrush also present. Several of these are winter-spring flowering, providing a diverse but still annually variable foraging resource for nectivorous bird species and arboreal mammals.	On Site and Study Area: Grey-headed Flying Fox highly likely to use trees when flowering as part of local resource. Squirrel Glider unlikely due to Insufficient extent, isolation and edge effects.  Likelihood of threatened birds using site trees very limited given competition with common woodland birds such as Noisy Miner and Rainbow Lorikeets, and other edge effects.  Study Area: As for site and more abundant, Squirrel Glider unlikely due to Insufficient extent, isolation and edge effects.



C	2
Y	1

Habitat Attribute/Type	Site	Study Area	Potential Values to Threatened Species Occurrence
Sap and gum sources	Bloodwood, Small-fruited Grey Gum, Forest Red Gum, Grey Ironbark and less preferred Spotted Gum and Tallowwood are potential sap sources for Yellow Bellied Gliders (NPWS 2003a) and Squirrel Gliders.	As for site.	On Site and Study Area: A few small and quite old sap incisions noted. Isolation of site from forest precludes Yellow-bellied Glider; and edge effects (eg predator exposure), limited carrying capacity, poor connectivity and limited understorey are major limitations on the occurrence of Squirrel Glider.
Primary preferred Koala browse trees	Tallowwood, Forest Red Gum, and Small-fruited Grey Gum are preferred Koala food tree species (DECC 2008).	As for site.	On Site and Study Area: No evidence of the Koala was recorded on site. Site only provides minor foraging values due to its limited extent.
Allocasuarinas	No Allocasuarina or Casuarina species were found on site.	A number of Black Oak in the road reserve to the east of the site.	On Site: Nil Study Area: Potential to provide a minor foraging resource for the Glossy Black Cockatoo, however no evidence of foraging found during survey and is isolated from other habitat.
Aquatic	Three separate dams occur on site. The dams are relatively small in size, with the largest measuring approximately 0.3ha in the west, with the eastern and southern <0.1ha. All have good cover of aquatic vegetation including <i>Persicaria spp, Lomandra spp, Typha orientalis, Ludwigia peploides</i> etc.  Plague Minnow noted in two of the 3 dams (third too heavily vegetated).	Drainage depression was dry and lacked any defined scours or pools.	On Site: The on-site dams have no value for threatened frogs due to isolation from source habitat and non-breeding habitat.  The dams are not considered large enough to support even occasional foraging from the Blacknecked Stalk.



## Statutory Ecological Assessment | Proposed Residential Estate, Blackhead Rd, Halliday's Point | September 2015

Habitat Attribute/Type	Site	Study Area	Potential Values to Threatened Species Occurrence	
Fruiting species	Absent.	Limited to Cheese Trees.	On Site: Nil.  Study Area: No preferred forage species for threatened rainforest birds and no preferred sources for Grey-headed Flying Fox.	
Passerine bird habitat	Poor habitat potential due to isolation, exposure, and lack of understorey and shrub layer. Area dominated by medium to large passerines typical of urban woodland habitats.	Some good structure but extreme edge to volume ratio and isolation from other habitat exposes nests and birds to extreme edge effects eg predation.	Poor prey potential for raptors dependant on smaller passerines. Very marginal to unsuitable for threatened passerines.	
Caves, cliffs, overhangs, culverts, bridges	Absent.	Absent.	Nil	
Small terrestrial prey	Minimal natural habitat for common terrestrial mammals, and very high predation risk (eg foxes).	Habitat potential in the road reserve to the east of the site is marginally better due to the presents of an understorey; however extreme edge to volume ratio and isolation from other habitat renders low diversity and abundance.	Minimal prey for forest owls, Quoll and diurnal raptors	



Figure 5: Location of hollow-bearing trees on site

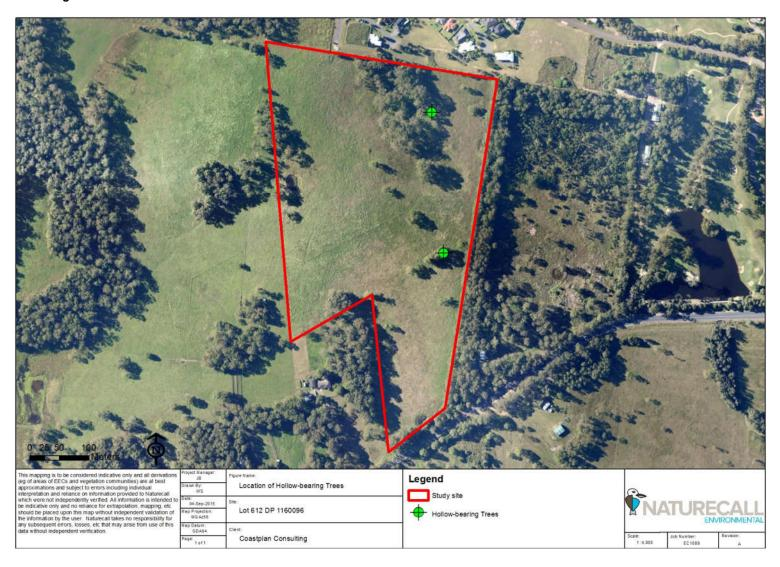




Photo 5: Hollow-bearing tree in paddock




Photo 6: Hollow-bearing tree with old sap incisions in remnant forest





#### 4.4.2. Observed/Detected Fauna

## 4.4.2.1. Direct Sightings and Secondary Evidence

Only common medium small woodland birds were observed on and adjacent to the survey area. These included Laughing Kookaburra, Pied Butcherbird, Eastern Rosella, Magpie, Magpie Lark, Scalybreasted Lorikeet and Noisy Miners.

The three dams on the site attracted common waterbirds such as the Wood Duck, and a Long-necked turtle was also observed in the larger western dam. These results were expected given the exposure of the site and high level of modification in the general area.

Only a small number of mammal species were opportunistically detected during the survey, a number of Red-necked wallabies, Eastern Grey Kangaroos and hares were observed during spotlighting.

A few small and old incisions indicative of gliders were observed on the Small-fruited Grey Gums on site. These were hypothesised to be from an old population of Sugar Gliders as no fresh marking were found and the low carrying capacity of the stand would exclude larger gliders.

#### 4.4.2.2. Spotlighting and Stag Watching

In general, only a small number of common species were detected ie a number of Red-necked wallabies, Eastern Grey Kangaroos, hares and a number of sleeping birds. The Grey-headed Flying Fox was recorded as 3 animals foraging in flowering Grey Ironbarks in the road reserve.

#### 4.4.2.3. Total Fauna Observed

The following table lists all fauna recorded by this survey

Table 4: Fauna recorded on and adjacent to the site

Observation Key: Obs - Observation; HC - heard calling

Group	Common Name	Species	<b>Detection Method</b>
	Red-necked Wallaby	Macropus rufogriseus	Obs, Scat
Mammals	Eastern Grey Kangaroo	Macropus giganteus	Obs, Scat
Maninais	European Hare*	Lepus europaeus	Obs, Scat
	Grey-headed Flying Fox	Pteropus poliocephalus	HC, Obs
	Australian Raven	Corvus coronoides	Obs, HC
	Masked Lapwing	Vanellus miles	Obs
Birds	Welcome Swallow	Hirundo neoxena	Obs
	Wood Duck	Chenonetta jubata	Obs
	Australian Magpie	Cracticus tibicen	Obs, HC

<sup>\*</sup> Indicates introduced species.



Group	Common Name	Species	Detection Method
	Magpie Lark	Grallina cyanoleuca	Obs
	Noisy Miner	Manorina melanocephala	Obs, HC
	Crested Pigeon	Ocyphaps lophotes	HC
	Rainbow Lorikeet	Trichoglossus haematodus	Obs, HC
	Scaly-breasted Lorikeet	Trichoglossus chlorolepidotus	Obs
	Southern Boobook	Ninox boobook	HC
	Galah	Eolophus roseicapilla	Obs
	Eastern Rosella	Platycercus eximius	Obs, HC
	Laughing Kookaburra	Dacelo novaeguineae	Obs
	Red Wattlebird	Anthochaera carunculata	Obs
	Willie Wagtail	Rhipidura leucophrys	Obs
Reptiles	Eastern long-necked turtle	Chelodina longicollis	Obs

# 4.5. Corridors and Key Habitats

Refer to Figure 6.

## 4.5.1. Regional and Sub-Regional Corridors

Regional corridors are typically >500m wide and provide a link between major and/or significant areas of habitat in the region. Ideally they are of sufficient size to provide habitat in their own right and at least twice the width of the average home range area of fauna species identified as likely to use the corridor (OEH 2015c, Scotts 2002). Sub-regional corridors connect larger landscaped features and are of sufficient width to allow movement and dispersal (generally >300m), but may not provide substantial species habitat (OEH 2015c, Scotts 2002).

The site and adjacent land within this section of the corridor are characterised by a mosaic of dry sclerophyll forest and cleared agricultural land. The western part of the site is currently mapped as part of a regional corridor and this section of land will be developed into residential dwellings and will retain very little to no value as a regional corridor post-development. While a negative effect, the section of corridor which the proposal will impact has very little value to the function of the overall corridor given:

- The small size of the land to be developed in comparison to the overall width of the corridor
- The lack of natural habitat within the corridor over the site overlap.



 The proposal does not create a barrier, restricting the movement of fauna along the overall corridor

Overall, the impacts which the proposed development will have on the Frogalla swamp, regional corridor are expected to be minimal.

#### 4.5.2. Local Corridors and Habitat Links

Local corridors provide connections between remnant patches of habitat and landscape features. Due to their relatively small area and width (they may be <50m), these corridors are subject to edge effects (OEH 2015c, Scotts 2002). Habitat links are evaluated in this report as links from habitat on site directly to similar habitat on adjacent land (Lindenmayer and Fisher 2006). These would be used by fauna, which depend solely or at least partially on the site for all of their lifecycle requirements, and/or dispersal (Lindenmayer and Fisher 2006).

The study area falls within a highly fragmented landscape due to a history of pastoralism. In this context, the site has only marginal connectivity to the extensive forest to the northwest, broken by pasture. The main patch of forest in the north offers some low value as a stepping stone from the forested road reserve on the eastern boundary to the southern limit of the large body of forest to the northwest, but the gap is >100m of open ground. These distances are in the upper limits of the range in which Squirrel Gliders and Brushtailed Phascogales will travel across fragmented landscapes (Gleeson and Gleeson 2012, van der Ree *et al* 2008, Goldingay *et al* 2011, van der Ree *et al* 2001), however it is not unknown for Koala's to travel these distances for foraging and dispersal purposes albeit at risk of predation or dog attack (McAlpine *et al* 2006, Wilkes and Snowden 1998).

The forested road reserve provides some local linkage from similar linear remnants in Tallwoods and adjacent land to the partially wooded road reserve along Blackhead Rd, but edge effects and narrow width severely limit its functional effectiveness. Furthermore, it only links to similar small linear remnants with limited carrying capacity, hence has minimal potential to be a likely corridor for threatened arboreals other than the Koala.

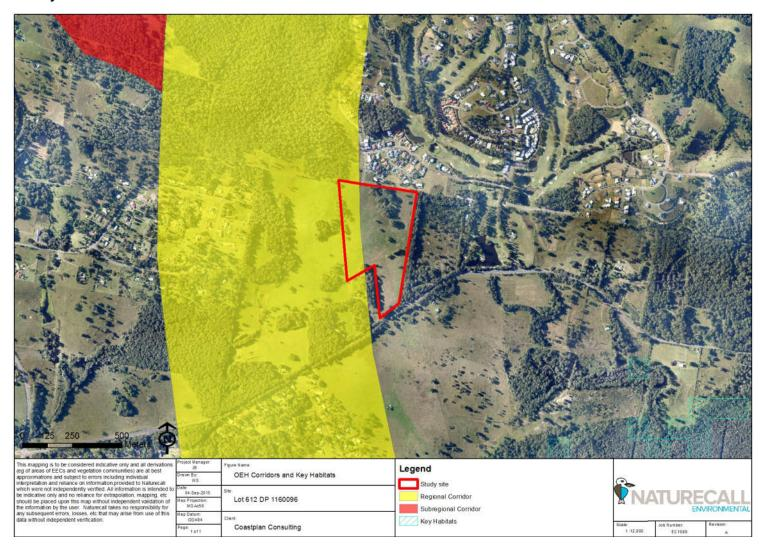
## 4.5.3. Key Habitat

Key Habitats are areas of predicted high conservation value for forest faunal assemblages, endemic forest vertebrates or endemic invertebrates; spatially depicted as a merging of mapped assemblage hubs, assemblage hot spots and centres of endemism (OEH 2015c, Scotts 2002).

The site is not mapped as Key Habitat.



Figure 6: OEH corridors and key habitats





# 4.6. Locally Recorded Threatened Fauna

The following table lists threatened species known to occur in the locality (OEH 2015a). The study area is located on land and does not encompass any ocean or estuarine areas, thus sea birds, etc, are not considered in this assessment.

Table 5: Locally recorded threatened fauna

Group	Common Name	Species	Legal Status	Distance from Study Site
Frogs	Wallum Froglet	Crinia tinnula	V-TSCA	Failford, Darawank, Nabiac sandplains, Hallidays Point
	Black-necked Stork	Ephippiorhynchus asiaticus	E-TSCA	Darawank Swamp, Rainbow Flat, Khappinghat Nature Reserve, Hallidays Point,
	Black Bittern	Ixobrychus flavicollis	V-TSCA	Failford
	Square-tailed Kite	Lophoictinia isura	V-TSCA	Tallwoods Drive, Diamond Beach, Khappinghat Nature Reserve
	Eastern Osprey	Pandion cristatus	V-TSCA	Saltwater National Park, Diamond Beach, Black Head
	Pied Oystercatcher	Haematopus Iongirostris	E-TSCA	Darawank Nature Reserve
	Little Tern	Sternula albifrons	E-TSCA	Diamond Beach
Birds	Glossy Black Cockatoo	Calyptorhynchus lathami	V-TSCA	Diamond Beach, Kiwarrak State Forest
	Little Lorikeet	Glossopsitta pusilla	V-TSCA	Failford, Rainbow Flat, Wallabi Point
	Powerful Owl	Ninox strenua	V-TSCA	Tallwoods reservoir, Hallidays Point, Wallabi Point
	Masked Owl	Tyto novaehollandiae	V-TSCA	Tallwoods area, Old Soldiers Rd, Black Head, North of Tuncurry
	Sooty Owl	Tyto tenebricosa	V-TSCA	Kiwarrak State Forest
	Varied Sittella	Daphoenositta chrysoptera	V-TSCA	Failford, Rainbow Flat
	Spotted-tailed Quoll	Dasyurus maculatus	V-TSCA, E-EPBCA	Rainbow Flat, northeast of Nabiac, Talawahl Nature Reserve,
Mammals	Brushtailed Phascogale	Phascogale tapoatafa	V-TSCA	North Tuncurry, Tallwoods reservoir, Rainbow Flat, Diamond Beach, Kiwarrak State Forest, Talawahl Nature Reserve
	New Holland Mouse	Pseudomys novaehollandiae	V-EPBCA	Kiwarrak State Forest, Talawahl Nature Reserve
	Squirrel Glider  Petaurus norfolcensis		V-TSCA	Possum Brush, Failford, North Tuncurry, Hallidays Point, Diamond Beach, Black Head



Group	Common Name	Species	Legal Status	Distance from Study Site
	Koala	Phascolarctos cinereus	V-TSCA, V-EPBCA	Tallwoods area, Red Head, Hallidays Point, Khappinghat Nature Reserve, Kiwarrak State Forest, Talawahl Nature Reserve
	Grey-headed Flying Fox	Pteropus poliocephalus	V-TSCA, V-EPBCA	Failford, Hallidays Point, Diamond Beach, Tallwoods area, Kiwarrak State Forest, Rainbow Flat
	Little Bentwing Bat	Miniopterus australis	V-TSCA	Hallidays Point, Black Head, Failford
	Eastern Bentwing Bat	Miniopterus schreibersii oceanensis	V-TSCA	Tallwoods, Failford, Nabiac, Black Head
	Southern Myotis	Myotis macropus	V-TSCA	Failford Rd, Joes Cutting Rd
	Greater Broad- nosed Bat	Scoteanax rueppellii	V-TSCA	Failford, North Tuncurry
	East-coast Freetail Bat	Mormopterus norfolcensis	V-TSCA	Black Head, Failford, North Tuncurry, Hallidays Point,
	Eastern False Pipistrelle	Falsistrellus tasmaniensis	V-TSCA	Failford

The following species are considered likely to occur in the locality (excluding sea birds, etc.) due to suitable habitat and regional records (some have been recorded within 20km).

Table 6: Regional threatened fauna potentially occurring in the locality

<sup>\*</sup> listed under EPBC Act 1999.

Animal Group	Potentially Occurring Species
Mammals	Yellow-bellied Glider, Eastern Pygmy Possum, Common Planigale, Eastern Chestnut Mouse, *Long-nosed Potoroo, Rufous Bettong, *Dwyer's Bat, Eastern Cave Bat, Goldentipped Bat, Yellow-bellied Sheathtailed-bat, Common Blossom Bat.
Birds	*Red Goshawk, Barking Owl, Bush-stone Curlew, Barred Cuckoo Shrike, Rose-crowned Fruit Dove, Flame Robin, Scarlet Robin, Brown Treecreeper, Diamond Firetail, Grey-crowned Babbler, Hooded Robin, Speckled Warbler, *Australasian Bittern, Brolga, *Regent Honeyeater, Painted Honeyeater, *Eastern Bristlebird, Eastern Grass Owl, Wompoo Fruit Dove, Swift Parrot, Little Eagle.
Reptiles	*Three-toed Snake-tooth Skink, Pale Headed Snake, Stephens Banded Snake
Frogs	*Wallum Sedge Frog, *Giant Barred Frog, *Stuttering Frog, *Green and Golden Bell Frog, Green-thighed Frog

## 4.7. Potential Occurrence Assessment

## 4.7.1. New South Wales

Each of the species listed in the above two tables have been evaluated for their potential to occur on the study site/area, as well as for the likely significance of the proposal and thus their eligibility for Seven Part Test assessment, in Appendix 1.



From this assessment, threatened species considered to potentially use the site (at best as a small part of a wider foraging range) are listed in the following table:

Table 7: Threatened fauna potentially occurring on or near the site

Species	Occurrence Type	Occurrence Likelihood		
Powerful Owl	Minute portion of large foraging territory, no suitable nesting hollows present.  At best very low chance foraging study area.			
Masked Owl	Minute portion of large foraging territory, no suitable nesting hollows present.	Low chance foraging in study area. Recorded nearby to east.		
Square-tailed Kite	Site offers some generic foraging opportunities as minute part of large foraging territory. Generic nest potential.	Moderate to high chance foraging over study area as small part of range. Historical records in study area from 2003.		
Glossy Black Cockatoo	Small area of potential foraging habitat in road reserve adjacent to site. At most used as minute fraction of local range centred in larger remnants to northwest and beyond. No potential nest trees in study area.	Low as seasonal opportunist depending on fruit abundance.		
Little Lorikeet	Potential seasonal nectar source and a few potential nesting hollows although subject to high competition.	Low to unlikely chance of occurrence on site as small part of foraging range.		
Squirrel Glider	A few potential sap trees however lack of understorey over most of site, lack of hollows and isolation are key limitations. Small area of potential habitat in Crown road reserve may offer marginal dispersal linkage. Unlikely to be resident in study area due to edge effects and insufficient carrying capacity.	Very low to unlikely chance of occurrence. Recorded in loosely connected habitat to southeast.		
Brushtailed Phascogale	Small area of potential habitat in Crown road reserve may offer marginal dispersal linkage. Unlikely to be resident in study area due to edge effects and insufficient carrying capacity.	Low to very low chance of occurrence. Recorded in loosely connected habitat to northeast.		
Koala	Site offers some generic foraging opportunities as a minute part of a large foraging territory	Low chance of occurrence. Recorded immediately north of the site as well as in loosely connected habitat to the north east		
Little Bentwing Bat, Eastern Bentwing Bat	Generic overfly and foraging as part of large range. Potential roost in hollow bearing trees	Moderate chance of foraging on site.		
Greater Broad-nosed Bat	Potential foraging on site. Potential roosts in tree hollows.	Fair chance of foraging and roosting.		
East-Coast Freetail Bat	Potential foraging in canopy and cleared grassland on site. Potential roosts in tree hollows.	Fair chance of foraging and roosting.		
Yellow-bellied Sheath- tailed Bat	The woodland which is situated along the eastern site boundary provides a windbreak which would be favourable to the Yellowbellied Sheath-tail Bat.	Low chance of foraging in study area.		



## 4.7.2. Commonwealth

The following species are considered by the DotE (2015a) Matters of National Environmental Significance search tool as potential occurrences in the locality. Marine birds, mammals and reptiles and all fish listed in the search are irrelevant as the site/study area does not contain habitat and the proposal has no potential to impact these species.

## **Threatened Species:**

The potential for these species to occur on the site is reviewed in Appendix 1.

#### Table 8: EPBC Act threatened fauna species potential occurrence assessment

Note: Likelihood of occurrence derived from opinions of consultants in consideration of known ecology of each species (see Appendix 1); and quality of habitat on-site. \* indicates listed on DotE website search.

Group	Common Name	Scientific Name	Listing Status	Recorded In Locality	Suitable Habitat On Site	Likelihood Of Occurrence On Site
	*Regent Honeyeater	Xanthomyza phrygia	CE	N	Limited preferred forage species. Unlikely to occur.	Due to extreme rarity and lack of significant extent of preferred habitat, unlikely to occur.
Birds	*Australian Painted Snipe	Rostratula australis	V	N	No suitable habitat.	Unlikely to occur.
	*Red Goshawk	Erythrotriorchis radiatus	E	N	Generic potential habitat forming minute fraction of such habitat.	Unlikely as not seen south of Clarence River.
	*Eastern Bristlebird	Dasyornis brachypterus	Е	N	No suitable habitat.	Unlikely to occur.
	*Australasian Bittern	Botaurus poiciloptilus	Е	N	No suitable habitat.	Unlikely to occur.

C	2
	)
1	5

Group	Common Name	Scientific Name	Listing Status	Recorded In Locality	Suitable Habitat On Site	Likelihood Of Occurrence On Site
	*Swift Parrot	Lathumus discolor	Е	N	Limited preferred forage species. Unlikely to occur.	Due to extreme rarity and lack of significant extent of preferred habitat, unlikely to occur.
	*Long-nosed Potoroo	Potorous tridactylus	V	N	No suitable habitat.	Unlikely potential to occur – no local records and patchy coastal records throughout its distribution.
Mammals	*Koala	Phascolarctos cinereus	V	Y	Site and adjacent forest has some preferred forage species.	Low potential perhaps as transient.
	*Spotted-tail Quoll	Dasyurus maculatus	E	Υ	Small area of potential habitat but surrounded by farmland. No proximate records.	Unlikely to occur.
	*Grey-headed Flying-fox	Pteropus poliocephalus	V	Y	Seasonally suitable for nectar foraging in study area.	Recorded in study area
	*Dwyer's/Large Pied Bat	Chalinolobus dwyeri	V	N	Generic forage habitat over forest. No potential roosts in study area.	Unlikely chance of occurrence.
	*Brushtailed Rock Wallaby	Petrogale penicillata	V	N	No suitable habitat in locality.	Extremely unlikely
	*New Holland Mouse	Pseudomys novaehollandiae	Е	Y	Poor habitat on site due to disturbance.	Unlikely to occur.



C	2
>	1

Group	Common Name	Scientific Name	Listing Status	Recorded In Locality	Suitable Habitat On Site	Likelihood Of Occurrence On Site
	*Green and Golden Bell Frog	Litoria aurea	V	N	No potential habitat – dams to small and isolated from source habitat.	Unlikely to occur.
Frogs	*Stuttering Frog	Mixophyes balbus	V	N	No suitable habitat and no local records.	Unlikely to occur.
	Wallum Sedge Frog	Litoria olongburensis	V	N	No suitable habitat and no local records.	Unlikely to occur.
	*Giant Barred Frog	M. iteratus	E	N	No suitable habitat and no local records.	Unlikely to occur.

## **Migratory Species**

No EPBC Act 1999 migratory species were recorded on the site by the survey. A significant number of EPBC Act 1999 listed migratory bird species are known (OEH 2015a) or considered potential occurrences in the locality (DoE 2015a). A search of the MNES website and literature review (Readers Digest 1990, DotE 2015b) also produced a list of likely occurrences. All of these species plus some considered by the consultant as potential occurrences in the LGA in similar habitat to that on the property are also shown in the following table, with an evaluation made on likelihood of occurrence based on cited ecology. Note this list excludes seabirds, etc as detailed above.



## Table 9: EPBC Act migratory species potential occurrence assessment

Common Name	Scientific Name	Predicted Type of Occurrence	Recorded In Locality (10km Radius)	Suitable Habitat On Site	Likelihood Of Occurrence On Site
*White-Bellied Sea-Eagle	Haliaetus benghalensis	Species and/or habitat likely to occur within area	Y	No suitable foraging habitat on site	Unlikely
Osprey	Pandion cristatus	-	Y	As for White-Bellied Sea-Eagle.	As for Sea Eagle.
Latham's Snipe	Gallinago hardwickii	Species or habitat may occur in area	N	No suitable foraging habitat on site	Unlikely
Painted Snipe	Rostratula benghalensis (australis)	Species and/or habitat may occur in area	N	No suitable foraging habitat on site	Unlikely
Cattle Egret	Egretta ibis	Species/habitat may occur in area	Υ	Some foraging habitat on site and stock present.	High
Great Egret	Egretta alba	Species/habitat may occur in area	Y	Very small area of foraging habitat in dams.	Low
Rainbow Bee-eater	Merops ornatus	Species/habitat may occur in area	Y	Suitable habitat in dry sclerophyll in reserve.	Low chance of occurrence
Regent Honeyeater	Xanthomyza phrygia	Species/habitat may occur in area	N	Limited preferred forage species. Unlikely to occur.	Due to extreme rarity and lack of significant extent of preferred habitat, unlikely to occur.



Common Name	Scientific Name	Predicted Type of Occurrence	Recorded In Locality (10km Radius)	Suitable Habitat On Site	Likelihood Of Occurrence On Site
Swift Parrot	Lathumus discolor	Species/habitat may occur in area	N	Limited preferred forage species.	Insufficient in study area – unlikely to occur.
Rufous Fantail	Rhipidura rufifrons	Breeding or breeding habitat may occur in area	N	Too open	Unlikely
Satin Flycatcher	Myiagra cyanoleuca	Breeding or breeding habitat likely in area	Υ	Too open	Unlikely
Black Faced Monarch	Monarcha melanopsis	Breeding or breeding habitat may occur in area	Υ	Too open	Unlikely
Spectacled Monarch	M. trivirgatus	Breeding or breeding habitat likely in area	Υ	Too open	Unlikely
White-throated Needletail	Hirundapus caudacutus	Species/habitat likely to occur in area	Υ	Yes as part of a broader area	Moderate-high, as transient
Fork-tailed Swift	Apus pacificus	Species/habitat may occur in area	Υ	Yes as part of a broader area	Fair as transient



# 5.0 SEPP 44 - Koala Habitat Assessment

## 5.1. Potential Koala Habitat Assessment

#### 5.1.1. Introduction

The identification of an area of land as Potential Koala habitat is determined by the presence of Primary Preferred Koala Browse tree species. These species are listed under Schedule 2 of SEPP 44: *Koala Habitat Protection* (DoP 1995).

Potential Koala Habitat is defined as areas where the tree species listed under Schedule 2 constitute at least 15% of the total number of trees in the upper or lower strata of the tree component. Primary preferred food species occurring in the Local Government Area (LGA) are: Tallowwood (*E. microcorys*), Scribbly Gum (*E. signata*), Grey Gum (*E. punctata*), Swamp Mahogany (*E. robusta*) and Forest Red Gum (*E. tereticornis*).

An area of land to which the policy applies to must be at least 1ha (and may include adjoining land in the same ownership).

### 5.1.2. Assessment

The site is greater than 1ha in area, and Tallowwood, Forest Red Gum and Small-fruited Grey Gum comprises greater than 15% of the canopy trees over at least 1ha (eg the northern forest remnant). Thus the site meets the definition of Potential Koala Habitat and a Core Koala Habitat Assessment is required.

## 5.2. Core Koala Habitat Assessment

As detailed in Appendix 4, the site failed to qualify as Core Koala Habitat as:

- Lack of recent or historical sightings of Koalas on site.
- Failure to identify an Area of Major Activity.

Consequently, a Koala Plan of Management is not required.

# 6.0 Impact Assessment

# 6.1. Direct Impacts

As previously mentioned, the proposal is to eventually construct a residential estate over the entire site. A preliminary concept is provided in Figure 2.

As a minimum, the proposal will require the removal of all the remaining forest and woodland vegetation over the site, including up to 2 potential/actual hollow-bearing trees, and a number of primary preferred Koala browse species. Overall it is estimated that 2.4ha of disturbed open woodland as well as open pasture throughout the 16.5ha site will be removed. A road may also pass at least once through the eastern Crown road reserve, removing a small area of forest here.



The drainage depressions are to become drainage reserves, with stormwater directed to appropriate treatment facilities in these areas before offsite discharge. The existing dams may be retained here or form part of this system. The *Freshwater Wetland* EEC in the northeast drainage line is to be retained, rehabilitated and buffered within the drainage reserve in this area (see section 7.1.1).

The establishment of the development and associated services will have the following direct potential impacts:

- Reduction of the site's carrying capacity due to loss of forest vegetation which offers foraging habitat eg nectar sources.
- Partial loss of around 4.8ha of land mapped as a regional corridor for the Frogalla swamp regional corridor
- Loss of most if not all of the site's preferred Koala browse species (Tallowwoods, Forest Red Gum, Small-fruited Grey Gum)
- Loss of a number of potential sap species for gliders.
- Loss of 2 hollow-bearing trees including a termitaria.
- Permanent prevention of recovery of native vegetation.
- Drainage modification via landform changes and establishment of hard surfaces.

## 6.2. Indirect Impacts

The following is an assessment of indirect impacts typically associated with developments of this nature:

Table 10: Indirect impacts of the proposal

The state of the s				
Threat	Literature Review	Assessment Of Proposal		
Direct mortality via clearing	Animals within hollows and fallen logs, as well as dense vegetation and leaf litter may be killed during clearing of these structures. This risk increases during breeding seasons (generally spring to late autumn), and cooler season when mammals and	As detailed above, up to 2 actual/potential hollow bearing trees will be removed. Any fauna potentially within these hollows thus will be at risk of direct mortality during felling, or increased predation risk after felling until they can locate alterative shelter.		
	reptiles enter torpor.	Appropriate hollow-bearing tree removal protocol and clearing supervision by an ecologist is recommended to be implemented to minimise this risk.		
Erosion and Sedimentation	Sedimentation and erosion impacts can occur at both the construction and establishment phases. Erosion/sedimentation may occur via erosion of fill material and disturbed soils, scouring of exposed soil, earthen banks and habitats adjacent to the development area via directed flow (eg stormwater), or where runoff is concentrated.	Standard mechanisms and controls should ensure the prevention of erosion and sedimentation during construction and post-development and such impacts do not extend beyond the development footprint.		
		There is potential for the development to bring increased flow rates into the EEC habitat in the northeast due to the increase in hard surfaces. Unmitigated, this has the potential to damage the EECs found in the study area through erosion and sedimentation. This is to be mitigated via vegetated buffer zones, and standard erosion and stormwater management.		



Threat	Literature Review	Assessment Of Proposal
Fencing	Fences have potential to obstruct the movement of threatened fauna across the site. Some threatened fauna can be injured by collision with wire fences, particularly barbed wire eg the Yellow-Bellied Glider, owls and Squirrel Glider have been recorded being injured by barbed wire fences (Lindenmayer 2002, Berrigan 2001c, Woodford 1999).	Aside from EEC in the northeast drainage depression and dams in other reserves, no habitat is expected to remain on site to which any likely fencing may pose a barrier or injury risk. As these habitats will at most be separated via indicative fencing such as bollards, barriers to habitat or injury threats are unlikely to increase.
Road Kills	Wildlife and particularly Koala road kills and injuries predominantly occur on high volume, high speed (60-100km/hr) streets and roads with poor visibility through sight interference (eg crests and corners) or poor visibility (eg inadequate street lighting) (Wilkes and Snowden 1998, Connell Wagner 2000, Port Stephens Council 2001, Lunney et al 1999, DECC 2008, AKF 2007).	The proposal introduce road traffic to the area with the construction of over 100 new homes, as well as the potential construction of access roads from the east. Should access roads be developed through the Crown road reserve to the east of the site, it will further increase potential for wildlife-vehicle collisions.  To minimise risk of this impact, it is recommended that low speed limits are encouraged through the use of engineering controls, combined with strategic lighting.
Edge Effects	The fragmentation and/or isolation of currently intact vegetation via partial/mosaic clearing and establishment of pastures, fences, buildings, trails, roads, etc, can have the following effects which are generally referred to as edge effects (Lindenmayer and Fisher 2006, Andrews 1990, Goosem 2002, May and Norton 1996, Catterall 2004, Dickman 1996, NPWS 2001, Kelly et al 2003, Cropper 1993, Downy 2003, Brown et al 2003):	Edge effects such as weed invasion and predation by cats and dogs have the potential to impact on retained EEC, but these effects are already a major threat to local biodiversity.  Proposal will thus see an incremental increase in existing threats, and increase potential new ones eg weed invasion of the EEC due to elevated nutrients from runoff if stormwater is inadequately treated. This risk is proposed to be mitigated via appropriate stormwater management and a vegetated buffer zone.
Alteration to Bushfire Regimes	Altered fire frequency can also ultimately simplify or alter the character of vegetation communities by removing fire sensitive species (eg convert wet sclerophyll to dry, or eliminate Allocasuarinas), and even develop fire-prone communities (eg promote development of a grassy groundcover). This has consequences for the fauna assemblage as well as species dependant on specific resources eg Glossy Black Cockatoo, Common Planigale and Green Thighed Frog (NSWSC 2000d).	No change to current fire risk as forest on site will be removed, and road reserve is not likely to be perceived as fire threat needing regular burning.
Eutrophication and pollution	Eutrophication and pollution of waterbodies can occur at both the construction and establishment phases, from on site effluent for dwellings, and from exudates and residues on bitumen roads which contaminate soil and water.  Contaminants and nutrients can escape via improper storage of petrochemicals and other chemicals, refuelling areas, surface runoff from on-site sewerage treatment areas and improper effluent disposal design, runoff from car washing and cement washdowns, and use of fertilisers	The construction over 100 dwellings will bring with it an increase in the amount of nutrient load from the site in stormwater. There will also be a dramatic decrease in the infiltration area of the site as a majority will contain roads, houses pavements etc. This has the potential to cause eutrophic conditions in the EEC's found in the study area, if stormwater controls are not adequate.
		E4



Threat	Literature Review	Assessment Of Proposal
	and herbicides on gardens.	
Noise, Vibration and Anthropogenic Disturbances	Noise effects on fauna in Australia are relatively poorly studied (Clancy 2001, Berrigan 2001d). Most evidence presented is anecdotal, but suggests most fauna have at least a fair degree of tolerance and adaptation at least to residential noise depending on species, situation, habitat/lifecycle stage affected, habitat significance, etc.	Noise generated by the proposal is unlikely to disturb fauna occurring on the site, with species expected to have a substantial tolerance to the current level of anthropogenic noise in the area from roads, agricultural activities and adjacent residential areas.
Weed Invasion	Disturbance of soil provides the opportunity for weed invasion. Weeds may also be transported to the site from vehicle, people (eg on clothing), etc, who visit the development area, and via introduced fill material.	Potential for weed propagules to be introduced on vehicles and earthmoving equipment. Exposed soil from earthworks will also be prone to weed invasion.  This is not considered a significant risk given the current level of weed invasion throughout the site and conversion to a residential area.  Remaining EEC and drainage reserves may be at risk of elevated weed inputs from additional nutrient-rich water flows and propagules from residential area. This is to be mitigated by rehabilitation of the onsite EEC, a vegetated buffer zone and adequate stormwater management.

# 7.0 Recommendations

# 7.1. Primary Recommendations

The following are recommended to be included as conditions of consent if the proposal is approved in order to mitigate the major potential ecological impacts of the proposal. The conclusions of this assessment assume these measures are implemented and effective in mitigating impacts.

### 7.1.1. Protection and Rehabilitation of the Freshwater Coastal Wetland EEC

The final layout of the proposed development is to be designed to retain the small area of *Freshwater Wetland* EEC in the northeast drainage line within the designated drainage reserve. This area is the local occurrence of this EEC, hence its removal would require a Species Impact Statement.

This area is to be subject to rehabilitation under a Vegetation Management Plan to remove pasture weeds and increase biodiversity. Rehabilitation should also include planting of sedges, herbs, grasses, trees and shrubs (in areas with suitable edaphic conditions) indicative of the original EEC which is likely to have been *Subtropical Coastal Floodplain Forest* EEC. A vegetated buffer comprising an ecotone of the two EECs and the current nearby dry sclerophyll forest species should be planted and extend upslope for at least 30m either side and upstream of the EEC: exclusive of APZs, services and road infrastructure. This vegetation will provide a buffer to edge effects as well as a filter strip for runoff.

The extent of the EEC to be buffered should be that area on site which contains remnant species characteristics of a Coastal Floodplain EEC, falls within the 1:100 ARI of the drainage depression, and



occurs on alluvial soils ie the extent of EEC habitat. Further investigations may be required to determine the extent of this area, and hence the extent of the buffer zone.

Stormwater is to be filtered through appropriate engineered structures before discharge into the EEC area, but should not be completely directed around the area as this will adversely alter the hydrological regime.

The reserve containing the EEC may be used for passive recreation including elevated walkways, but the outer edges should be planted with pungent-leaved plants to discourage track making and other intrusions. Rear yards should also not adjoin the reserve directly to discourage impacts such as encroachment via lawn extensions; storage of trailers, boats and caravans; and dumping of green wastes.

## 7.1.2. Crown Road Reserve Crossing

If roads are required to cross the Crown road reserve, the following is to be implemented:

- Engineering design is to include structures which reduce safe maximum speed to 40kph where the road passes through the vegetation to minimise risk of vehicle collision with wildlife.
- Artificial lighting is provided to maximise driver detection. Such lighting should include shielding to minimise light spillage into the adjacent vegetation and focus light direction to the crossing.

## 7.1.3. Tree Protection During Clearing

Any trees/habitat to be retained is be clearly marked prior to commencement of construction eg temporary fencing, flagging tape and/or spray paint to clearly identify what trees/habitat are to retained.

This will be critical to ensure protection of the EEC in the northeast drainage line.

## 7.1.4. Pre-Clearing Survey and Clearing Monitoring

The following ameliorative measures should be carried out to minimise the risk of injury or stress to Koalas and other fauna during clearing works on site.

- The area of work is to be inspected for Koalas and other fauna by an approved ecologist immediately prior to commencement of any vegetation removal involving machinery and/or tree-felling.
- 2. If a Koala is present in an area subject to vegetation removal/modification, it is preferred works are suspended until the Koala moves along on its own volition. If the Koala is located in a position that a 25m buffer may be established, works may proceed outside this buffer.
- 3. Pre-clearing checks should be undertaken in the vegetation to be removed and include searches of habitat eg lifting and destruction of logs, searching of termitaria mounds, searches for bird nests, and raking of leaf litter. Other than Koalas, any detected fauna is to be relocated off-site to nearby suitable areas (preferably within their natural home range) prior to clearing commencement.
- 4. Until all ground habitat components and hollow-bearing trees are removed, the ecologist is to remain on site to supervise clearing to retrieve any fauna detected during works, undertake appropriate action (eg euthanize severely injured animals).



## 7.1.5. Hollow-bearing Tree Felling and Animal Welfare Protocol

The hollow-bearing trees proposed to be removed may contain fauna at the time of clearing. Such fauna may be placed under stress, injured or killed during tree felling via:

- Being nocturnal or in torpor, and unable to escape prior to the tree falling.
- Collapse of the hollow when it impacts the ground.
- Collision with internal walls or via being thrown out when the tree falls.
- Being present as young eg. eggs.

In general, any hollow bearing tree removal must be undertaken via a method that will minimise the risk of injury/mortality of potentially denning/roosting fauna within the limitations of Occupational Health and Safety (OH&S) Guidelines. Undertaken with due care, this practice can demonstrably avoid mortality of common and threatened species during felling of hollow-bearing trees, thereby substantially reducing the potential significance of development impacts. The following general guidelines are recommended:

- 1. Hollow-bearing trees should be removed via a method that does <u>not</u> require traditional tree felling methods i.e. clear-drop chainsaw cut or bulldozer/excavator "rip and push" methods undesirable due to the violence of tree-ground impact and associated high risk of injury/mortality to fauna (e.g. via hollow collapse, collision with walls, etc). Options include:
  - The use of an excavator or similar machine with a harvester head or similar attachment, which can hold the trunk while the tree base is sawn, and then the lowers the tree to the ground for inspection (preferred method, but limited in practicality to small to medium sized trees).
  - Use of a crane to hold the tree while the base is sawn, and then lower the tree to the ground for inspection (preferred method).
  - An arborist is to remove the tree via a top-down process. During this process, the arborist
    is to inspect the hollows for signs of fauna using a torch and/or snake-eye inspection
    camera. If fauna are present, the arborist is to follow the ecologist's instructions to minimise
    risk of fauna mortality/stress.
- 2. An ecologist <u>must</u> be present during felling of the hollow bearing trees to monitor clearing, capture any resident animals injured or not evacuating, and undertake appropriate emergency actions if required e.g. euthanasia or transport animal to veterinary treatment (care at proponent's cost) or care by FAWNA (with a donation by proponent to cover all carer and treatment costs).
- 3. Hollows are to be immediately inspected once the tree is felled (within OH&S guidelines) for injured individuals or abandoned offspring, and appropriate measures undertaken. All rehabilitated animals are to be released in the retained habitat directly on/or adjacent to the site.
- 4. If hollows cannot be cleared of fauna, the fallen tree must either be allowed to sit overnight, or may be sectioned by chainsaw to clear hollows of fauna. It may then be destroyed/stacked for destruction.

The ecologist is to provide a brief report to GTCC within 14 days of works detailing the methods used, details of the hollows (aperture width, depth, evidence of use) and outcomes of any fauna rescue.



## 7.1.6. Replacement Nest Boxes

The hollows to be removed in the hollow-bearing trees removed for the proposal are to be offset with replacement nest boxes at a ratio of one per observed hollow (potential or actual). Nesting boxes specifically catering to gliders, small parrots and Yangochiropteran bats are recommended given current hollow size. These are recommended to be mounted in the patch of trees to remain in the southern drainage reserve.

The boxes are to be sourced by a reputable supplier and installed by an ecologist on retained mature trees before clearing commences.

## 7.1.7. Erosion and Sediment Control

Council's standard sediment and erosion control measures will be required during construction to ensure on site and nearby watercourses are not impacted upon, and most importantly the *Freshwater Wetland* EEC.

# 7.2. Secondary Recommendations

## 7.2.1. Specifications for Landscape Plantings

Any landscaping proposed as part of the development should give due consideration to the establishment of native plants as ornamental species to maintain and/or increase biodiversity, provide replacement habitat, and maximise water efficiency.

Recommended species for planting should include locally indigenous *Eucalypts, Angophoras, Grevilleas, Banksias, Melaleucas, Acacias, Allocasuarinas* and *Callistemons* (especially Winterflowering species which are useful for the Little Lorikeet, gliders, honeyeaters and Grey-headed Flying Fox e.g. *Banksia integrifolia*); and fruiting rainforest species such as Brush Cherry (*Syzygium australe*), figs, *Acronychia spp, Cryptocarya spp*, etc.

Where possible, plantings should preferably not be in parkland style or isolated trees as this minimises their effectiveness to provide habitat to all but common medium sized species (e.g. Currawongs and Indian Mynahs) and may become detrimental to the presence of other species (Catterall 2004). Rather, plantings should be planned to recreate a natural structure (i.e. layered). Such plantings thus would consist of at least one or two canopy trees, underlain by a few understorey trees, and finally a number of shrubby species. This multi-layered planting can provide effective aesthetics while supporting passerine birds (who depend on the lower stratums and structural complexity), Yangochiropteran bats, and canopy species such as birds, arboreal mammals and Yinpterochiropteran bats (Catterall 2004).

Planting out of the southern drainage reserve with native species to offset the loss of Koala food trees and other habitat on site is encouraged provided it does not compromise water quality treatment facilities and objectives.



## 7.2.2. Artificial Lighting

To ensure anthropogenic impacts are minimised, it is recommended that artificial lighting be kept to a minimum and be of a localised and low luminosity, with light directed to the ground and not onto retained trees/adjacent vegetation.

# 8.0 Seven Part Test Assessment

## 8.1. General Overview

The 7 Part Test is used to determine whether a proposed development is likely to have a significant effect on threatened species, Endangered Ecological Communities, Endangered Populations and Critical Habitat listed under schedules of the *Threatened Species Conservation Act 1995* known or considered reasonably likely to occur in the area influenced by a development proposal. Considerations must be given to the possible significant impacts a proposed development may have on threatened species, populations, ecological communities, and their habitats (DECC 2007).

The content of the 7 Part Test is specified by Section 5A of the *Environmental Planning and Assessment Act 1979*, as amended by the *Threatened Species Act 1995*, which in turn has been amended by the *Threatened Species Conservation Amendments Act 2002*.

### 8.1.1. Entities to be assessed

No threatened flora species were detected on site or are considered potential occurrences, hence none are subject to assessment.

A low quality example of probably derived *Freshwater Coastal Wetland* EEC occurs on site, and small remnants of the EEC - *Subtropical Floodplain Forest on Coastal Floodplains* also occur in the study area. Both of these EECs are to be assessed.

The Grey-headed Flying Fox was the only threatened species recorded by survey in the study area, and is automatically subject to assessment.

The following species are subject to the 7 Part Tests, as on the basis of habitat evaluation (see Appendix 1), they are conservatively considered likely to at least periodically use some habitat on the site or in the study area at some time (eg now or if they were to potentially recover and expand):

- Mammals: Brushtailed Phascogale, Squirrel Glider, Koala, Little Bentwing Bat, Eastern Bentwing Bat, East Coast Freetail Bat, Greater Broad-nosed Bat Yellow-bellied Sheathtailed Bat,
- Birds: Powerful Owl, Masked Owl, Square-tailed Kite, Little Lorikeet, Glossy Black Cockatoo.

Brief ecological profiles are provided in Appendix 1 for these species. More complete profiles can be found online (DoE 2015b, OEH 2015b), and these and the references listed in this assessment were used in combination with personal knowledge when undertaking the impact assessment.



## 8.1.2. Local Populations Occurrence

The guidelines associated with the revised factors have provided definitions for key terms with the most significant being that of the "local population" and "local occurrence" as follows (DECC 2007):

**"Local population**: the population that occurs in the study area. The assessment of the local population may be extended to include individuals beyond the study area if it can be clearly demonstrated that contiguous or interconnecting parts of the population continue beyond the study area, according to the following definitions.

- The local population of a threatened plant species comprises those individuals occurring in the study area or the cluster of individuals that extend into habitat adjoining and contiguous with the study area that could reasonably be expected to be cross-pollinating with those in the study area.
- The local population of resident fauna species comprises those individuals known or likely to
  occur in the study area, as well as any individuals occurring in adjoining areas (contiguous or
  otherwise) that are known or likely to utilise habitats in the study area.
- The *local population* of *migratory or nomadic fauna* species comprises those individuals that are likely to occur in the study area from time to time...."

The local population of the potentially occurring threatened species is thus defined as follows:

**Table 11: Definition of Local Population** 

Species	Local Population
Forest Owls	Local pair of birds which may include site/study area as small portion of large foraging territory. Local population thus requires much more habitat that found within study area to meet lifecycle requirements.
Square-tailed Kite	The local breeding pair for which the study area may constitute a minute portion of larger potential foraging territory. Local population thus requires much more habitat that found within study area to meet lifecycle requirements.
Glossy Black Cockatoo	Local individual/ pair/ flight of bird/s which may include site/study area as small portion of large foraging territory due to the presents of Black Oak. Local population thus requires much more habitat that found within study area to meet lifecycle requirements.
Little Lorikeet	Any individuals potentially using habitat within the site/study area depending on flowering incidences and competition with common con-specifics. Local population requires much more habitat that found within study area to meet lifecycle requirements.
Koala	Any individual potentially using site/study area for occasional foraging or during dispersal from habitats outside the study area.
Squirrel Glider	All potentially occurring individuals, probably transient and dispersing from adjacent habitats outside the study area, given ecology of the species and habitat limitations of the site and study area.
Brushtailed Phascogale	All potentially occurring individuals potentially occurring in the study area, most likely as transients from habitats outside the study area, given ecology of the species and habitat limitations of the study area.



Species	Local Population
Yangochiropteran bats	Any individuals potentially using habitat within site/study area depending on lifecycle stage/seasonal range and time of year (ie season) and con-specific competition. Due to the ecology of these species, the local population requires much more habitat that found within study area to meet lifecycle requirements.
Grey-headed Flying Fox	Any individuals using foraging habitat within study area depending on seasonal flowering incidences. Local population thus requires much more habitat that found within study area to meet lifecycle requirements.

The local occurrence of the EECs as per the DECC (2007) definition is that within the study area. Due to extensive modification within the drainage depression on adjacent land, the local occurrence of the *Freshwater Wetlands* EEC appears to be restricted to the small area in the lower section of the northeast drainage line on site. The local occurrence of the *Subtropical Floodplain Forest on Coastal Floodplains* EEC in the study area appears to be limited to the two small patches just off site in the Crown road reserve to the east, and the Blackhead Road reserve to the south.

## 8.2. Seven Part Test Assessment

### 8.2.1. Seven Part Test Structure

To minimise repetition and superfluous information, the responses to the 7 Part Tests are structured as follows:

- Part (a) is generally answered per species in a dedicated section if impacts are more acute and require more detailed evaluation. For less affected species, species are grouped together based on broadly common ecology (i.e. mobile bird species such as the owls or species with similar habitats such as the Yangochiropteran bats) or similar impacts, and subject to a common 7 Part Test response to part (a).
- Parts (d) and (f) are answered per species or collectively depending on the nature of impacts.
   Part (b) deals with Endangered Populations Part (c) applies specifically to EECs, which is not relevant to this proposal. Part (e) deals with Critical Habitat, which is not relevant to the proposed works.

## 8.2.2. Seven Part Test Responses

(a) in the case of a threatened species, whether the action proposed is likely to have an adverse effect on the life cycle of the species such that a viable local population of the species is likely to be placed at risk of extinction,

#### Yangochiropteran bats:

All of the subject bat species require home ranges or seasonably variable ranges that far exceed the site/study area at least seasonally depending on lifecycle stage or due to their ecology e.g. summer migrants in the south of the bioregion eg Dwyer 1966, 1968, OEH 2015b, ABS 2013, Smith *et al* 1995, Churchill 2009, etc). Hence ecologically, while an individual/s may use the site/study area for foraging or possibly roosting in tree hollows at some time, any potentially occurring local population of these species would extend well beyond the site/study area to meet all their full lifecycle requirements.



The site and study area provides only a relatively small area of potential foraging habitat for the subject Yangochiropteran bats (the frontage with the Crown road reserve provides the best structure for bats which forage along forest-pasture interfaces), with the presence of a few hollow-bearing trees offering potential roosts. The latter would however be subject to high competition with common species of birds, bats and other mammals (eg lorikeets, rosellas and common bats). Habitats in the study area are in a similar state of disturbance to those on site, however higher quality habitat exists within 1km of the site and tentative linkages occur to large expanses of State Forest and Nature Reserves to the north and south. Occurrence in the study area is thus likely to be short and term for non-critical lifecycle stages.

The proposal will require the removal of approximately 2.4ha of disturbed open woodland over the site including 2 hollow-bearing trees which may offer potential roosts. In the context of the extensive habitat available to these bats in the locality however, this only represents only a minor fraction of potential habitat and its loss is not likely to significantly impact on their foraging success or ability to raise young. Further, critical life stages are unlikely to occur on site due to exposure to edge effects (eg elevated predation and competition). Nest boxes are recommended to be installed to offset the loss of hollows on site.

Given the above, and that no new threat or barrier will be established, it is considered that the proposal has no potential to place a local viable population at risk of extinction.

## **Grey-headed Flying Fox**

The *Eucalyptus* and *Corymbia spp.* on site offer generic seasonal foraging habitat for this species, and the species was recorded during the surveys.

The site and study area are not suitable roosting habitat and the nearest known areas are at Diamond Beach and Khappinghat Nature Reserve to the north (OEH 2015a).

Due to the ecology of the species, the site/study area only has potential to form a small to minute part of a local breeding colony's seasonal range, and consequently, a local population needs to fulfil the majority of its lifecycle requirements well beyond the site/study area.

The proposal will result in the loss of up to 2.4ha of disturbed open woodland with some scattered trees over the site which offers a potential nectar source. This loss is only considered a very minor negative effect on the Grey-headed Flying Fox and is highly unlikely to impact this species given that no potential roosting habitat is affected and that extensive areas of higher quality habitat occur in the locality which would support the local population.

Overall, given the ecology of the species, that no barrier to connectivity will be created; and that the local population of the subject species would extend well beyond the confines of the site/study area to meet the majority of its life cycle requirements: the order of magnitude of the proposal's sum negative effect is not considered sufficient to result in a direct decline (i.e. reduce viability) of the local population of any of the subject species.

#### Square-tailed Kite and Forest Owls

These species require very large territories that far exceed the site/study area (OEH 2015b, Debus 2012, DECC 2006). Hence the site only has potential to form a small to minute part of their range, and



consequently, a local population needs to fulfil its lifecycle requirements well beyond the site and study area.

The site and study area offers some low value generic potential foraging opportunities for these species but prey diversity and abundance is expected to be limited due to the fragmentation, low carrying capacity, and edge effects.

There are no nest trees for the owls, and the forest and woodland trees offer only generic nest sites for the Square-tailed Kite. No raptor nests were found, and the local landscape has an abundance of similar habitat.

The proposal will remove an estimated 2.4ha of disturbed open woodland which represents only a fraction of the habitat required by these species to fulfil their lifecycle requirements. Further, no new barriers will be created and the extent of higher quality habitat in the locality is relatively extensive.

Thus it is evident that the proposal will not result in a direct decline of the local population of these birds.

### **Glossy Black Cockatoo**

The Glossy Black Cockatoo was not recorded on site during the survey, with the nearest record approximately 2km south (OEH 2015a).

The Glossy Black Cockatoo feeds exclusively on Allocasuarinas such as *A. littoralis* and *A. torulosa* in the North Coast bioregion. Due to variable fruiting, it requires very large home ranges (Clout 1989, Smith *et al* 1995, OEH 2015b).

Allocasuarinas are scattered throughout the Crown road reserve along the site's eastern boundary, but insufficient to provide any more than a few days seasonal foraging. There are no potential nest sites in the study area. Hence a local population would need to fulfil its lifecycle requirements well beyond the site/study area.

The proposal has only very minor potential to impact this species due to the development of access roads to the east which may remove a few potential food trees. Increased human presence could potentially discourage the bird from foraging, but it has been recorded foraging in peri-urban remnants and rural-residential areas. Even if displaced, the Crown reserve road habitat is incapable of providing a significant proportion of the local population's sustenance, hence is highly unlikely to disrupt the bird's lifecycle.

Given this; that no new barriers or significant increases in secondary impacts to the species will be created; and that the local population would not be reliant on habitat in the study area to fulfil lifecycle requirements: the order of magnitude of the proposal's sum negative effect is not considered sufficient to result in a direct decline (i.e. reduce viability) of the local population of the Glossy Black Cockatoo.

#### **Little Lorikeet:**

The proposal will see loss of up to an estimated 2.4ha of disturbed open woodland offering generic potential foraging resources for the Little Lorikeet. Associated with this is the potential loss of up to 2 hollow-bearing trees, although the hollows are considered to be used by the Little Lorikeet due to local competition from rosellas, bats, Sugar Gliders and lorikeets.



Given the ecology of the species, and limitations of the study area, the extent of loss in terms of local habitat extent is clearly minimal and foraging success of this bird is unlikely to be disrupted; and known or likely nesting habitat is not affected. Therefore it is considered that the impacts of the proposal are unlikely to compromise the viability of a local population

#### Koala:

The Koala was not recorded on site during the field surveys. Records occur within 100m and there is a known Koala population in the Halliday's Point area (AKF 2002).

Scat surveys as per Philips and Callaghan (2011) and AKF (2002) were conducted, with all potential browse species on site searched for any signs of Koalas in anticipation of applying the SAT method. However, no signs of Koalas were found on site and activity levels were recorded as 0. Hence it seems likely that any possible occurrence on site would at most be transient individuals dispersing throughout the landscape.

The proposal will result in the loss of approximately 2.4ha of disturbed open woodland which includes some Tallowwoods, Forest Red Gums and Small-fruited Grey Gums (preferred/primary browse species/secondary browse species). In context of habitat in the wider area and known records, this represents a minor contraction but also an incremental and cumulative contraction of the local potential foraging resource. While acknowledge as contributing to the primary cause of decline for this species, the potential impact on breeding and persistence of the local population of Koalas is expected to be significant given the following:

- The site does not constitute Core Koala Habitat;
- No area of activity was identified;
- Koalas are unlikely to permanently occupy the study site or breed there due to the limited extent
  of habitat, presence of higher quality habitat on surrounding lands and poor nutrient status of
  the site's soils; and
- No barrier is likely to be put in place to prevent access to the remaining vegetation in the study area and hence the study area should retain the capability to support occasional foraging or dispersing Koalas.

The potential for indirect impacts from vehicle strikes, dog attacks are expected to be moderately increased by the proposed works. The addition over 100 dwellings on the site will result in an increase in traffic and dogs in the area particularly if access roads are developed through the road reserve to the east of the site. As the Koala has only low potential to occur, this is considered a low threat. However, if roads pass through the Crown road reserve, artificial lighting and speed inhibition structures are to be provided to reduce safe effective speed to 40kph to minimise vehicle strike risk.

Overall it is considered that the impact on the local Koala population is only in terms of removal of potential forage and refuge trees, as well as an increase in indirect impacts through added traffic and dog pressure in an area which is not evidently significant to the local population. Given this, neither breeding nor foraging success of Koalas in the local population is likely to be significantly affected, and consequently the proposed development is unlikely to affect the life cycle such that a viable population of Koala is likely to be placed at risk of extinction.



### Squirrel Glider and Brushtailed Phascogale:

Neither of these species have been recorded in the study area, however records exist in tentatively interconnected habitat in the locality (OEH 2015a).

The habitat on site and more so in the Crown road reserve represents (in only very broad terms) generic potential foraging habitat for these species. The lack of a flowering understorey over most of the site and canopy gaps >100m from the nearest area of substantial forest is however a key limitation for the Squirrel Glider; and the Crown road reserve also offers only low quality habitat as it lacks preferred species and is subject to extreme edge effects, and does not directly interlink to any other significant habitat capable of independently supporting local viable populations.

Hollow-bearing trees are present on site only as 2 trees (one isolated in the paddock) with a few more in the adjacent road reserve, however these few potentially suitable hollows would be subject to very high competition with the Sugar Glider, lorikeets, etc. Given both species also require multiple hollows within their range (Gibbons and Lindenmayer 2002), this is a key limitation on their potential occurrence.

Overall thus, the site and Crown road reserve contains only a small remnant of low value habitat within a highly fragmented local landscape. Both are insufficient in extent to meet the full lifecycle requirements of a minimum breeding unit of either species, and hence would incur a reliance on nearby minor fragments, which are also low quality and poorly connected to any refuge habitat. This would predispose any animals in the study area to elevated risks of predation and other edge effects, and limit key lifecycle stages such as dispersal, as well as constrain fecundity (Lindenmayer and Fisher 2006).

Given the above, the subject species are considered highly unlikely to have a viable population in the study area, and occurrence would probably only at best be as rare incidental transients dispersing across the broader landscape from higher quality habitat to the northwest.

The proposal will mainly impact these species via a small but incremental and cumulative loss of potential carrying capacity as a number of trees offering nectar, sap and pollen sources and an insect foraging substrate will be removed. Given these trees form only a small portion of the local abundance of this resource, are concentrated within a relatively isolated and highly modified remnant, and are not currently or likely to form part of the home range of the local population: while a negative effect, this is not considered sufficient to undermine the local population's ability to obtain sufficient sustenance and raise young.

The likely loss of hollow-bearing trees on site is unlikely to impact these species given that they are likely to be occupied by common species and unlikely to be used due to their relative isolation. Notwithstanding, replacement nest boxes are proposed to be installed to offset any that are removed and measures are recommended to minimise mortality risk during tree felling.

The proposal may also impact these species via vehicle strikes and creation of a gap in the Crown road reserve. The gap will be at most 20m wide, and is considered crossable by the Squirrel Glider via gliding, and occurrence of Phascogales in rural-residential estates and rural isolates suggests capability to cross small gaps. With provision of engineering speed control and suitable lighting, this fragmentation thus should not prevent potential use of the Crown road reserve for dispersal.

The introduction of >100 dwellings will also elevate the local abundance of cats, which may potentially roam the Crown road reserve and increase predation risk. Given current extreme edge effects of the



area, while a negative effect, the current threat is already considered extreme by native and feral predators. Hence the current threat status of the study area are not expected to significantly change.

Overall thus, while the proposal will have a net negative impact on the current carrying capacity and habitat quality of the site/study area; the impact is not considered likely to be of sufficient order of magnitude to adversely affect the local population's life cycle to the point that it would be at significant risk of loss of viability.

(b) in the case of an endangered population, whether the action proposed is likely to have an adverse effect on the life cycle of the species that constitutes the endangered population such that a viable local population of the species is likely to be placed at risk of extinction,

No Endangered Population occurs on site or in the study area, hence none are affected by the proposal.

- (c) in the case of an endangered ecological community or critically endangered ecological community, whether the action proposed:
  - i. is likely to have an adverse effect on the extent of the ecological community such that its local occurrence is likely to be placed at risk of extinction, or
  - ii. is likely to substantially and adversely modify the composition of the ecological community such that its local occurrence is likely to be placed at risk of extinction,

A small, possibly derived and low quality example of the EEC – Freshwater Wetlands on Coastal Floodplains was found above the dam in the northeastern drainage line. This EEC appears likely to be the last vestiges of a formerly larger occurrence of the EEC – Subtropical Floodplain Forest on Coastal Floodplains, which now occurs as very small patch where the drainage line remains vegetated in the Crown road reserve; and similarly in the outer edge of the Blackhead Road reserve adjacent to the dam in the southern drainage depression. Habitat for both EECs occurs beyond these areas, but appears to have been effectively displaced by previous pastoralism, road construction and development. Hence both EECs now have a very limited local occurrence.

The proposal has been recommended to retain the EEC occurrence on site within a protected area which is to be rehabilitated and buffered by planted native vegetation. Stormwater management measures are also to be designed to ensure water discharged over the stormwater treatment chain to the area does not lead to degradation (eg eutrophication) or adverse alterations to the hydrological regime. The latter will also benefit the off-site occurrences of the EEC.

Given the above, the proposal is not likely to place the local extent of these EECs at risk of extinction.

- (d) in relation to the habitat of a threatened species, population or ecological community:
  - i. the extent to which habitat is likely to be removed or modified as a result of the action proposed,

The proposal will see removal of 2.4ha of modified dry sclerophyll forest, with the remainder being pasture with some scattered trees. The on-site EEC and all 3 dams are expected to be retained within drainage reserves.



# ii. whether an area of habitat is likely to become fragmented or isolated from other areas of habitat as a result of the proposed action, and

The study area falls within a highly fragmented landscape with at best marginal connectivity to a large body of forest to the northwest, and some tentative local corridors which run along the bottom and eastern boundaries of the site. Further east north and south, cleared pastoral land and Tallwoods village pose major barriers to many fauna groups due to lack of forest connectivity.

The proposal will see the removal of the patch of disturbed woodland located in the north of the site. This patch of disturbed woodland is separated from habitat to the northwest by approximately 140m, and to marginal habitat to the east in the narrow Crown road reserve by approximately 100m. These distances are at the upper limits of the range in which Sugar Gliders and Brushtailed Phascogales will travel across open ground (eg Rhind 1996, van der Ree *et al* X, Smith and Murray 2003), however it is not unknown for Koala's to travel these distances for dispersal (AKF 2007, Wilkes and Snowden 1998).

The loss of the northern remnant will increase fragmentation by removing the stepping stone provided by modified woodland in the central north to the northwest, however given the minimal source habitat for forest fauna to the east and south, this is considered insignificant. The linkage provided by the Crown road reserve on the east will essentially remain, at most crossed by 1-2 roads which will have fauna crossing mitigation measures implemented ie speed reduction and lighting, and gap width limited to about 20m at most.

Thus the extent of fragmentation created by the proposal will be limited, and will not result in the isolation of any areas of habitat significantly greater than current isolation. As such, the proposal is highly unlikely to disrupt the current local movements of the subject species.

 the importance of the habitat to be removed, modified fragmented or isolated to the long-term survival of the species, population or ecological community in the locality;

The vegetation on site and in the study area evidently has a significant disturbance history and has a number of major habitat limitations. For most of the subject species, the vegetation on the site only represents at best a minute area of generic potential foraging habitat and seasonal foraging resources eg flowering eucalypts.

Overall, the site is unlikely to constitute an important area of habitat for any of the subject species and none would be reliant on the habitat resources provided by the site or study area alone. The proposal will therefore not impact on the long term survival of any of the subject species in the locality.

(e) whether the action proposed is likely to have an adverse effect on critical habitat (either directly or indirectly),

No relevant areas of critical habitat have been declared, as yet, under Part 3 of the TSCA.



# (f) whether the action proposed is consistent with the objectives or actions of a recovery plan or threat abatement plan,

Draft/final recovery plans have only been prepared for the Forest Owls (DEC 2006), Grey-headed Flying Fox (DECCW 2009) and Koala (DECC 2008). Priority actions have been identified for all of the other species (OEH 2015b).

For these and all the other species: as the proposal will remove or modify habitat, and contribute to secondary impacts, it will not be considered strictly consistent with objectives of a recovery plan, threat abatement plan or priority action now or in the future, as it will slightly cumulatively contribute to the primary cause of the decline of these entities. However, as this habitat is of low value and common in the study area and locality, its loss will have minimal consequence for their viability in the short or long term.

# (g) whether the action proposed constitutes or is part of a key threatening process or is likely to result in the operation of, or increase the impact of, a key threatening process.

The TSCA defines a "threatening process" as "a process that threatens, or may have the capability to threaten, the survival or evolutionary development of species, populations or ecological communities".

The proposal will or may contribute (to varying extents) to the following Key Threatening Processes (KTP):

**Table 12: Contribution to Key Threatening Processes** 

КТР	Extent/Manner Which Proposal Affects KTP
Human induced climate change (NSWSC 2000d).	Removal of vegetation and use of fossil-fuelled vehicles and machinery to carry out works. Relative to other sources, this incremental contribution is however minimal.
Clearing of native vegetation (NSWSC 2001).	Proposal will see removal of up to 2.4ha of modified forest/woodland. Some of this will be offset via rehabilitation of the EEC on site and establishment of a vegetated buffer.
Removal of dead trees and dead wood	Loss of minor woody debris in small patch of forest considered insignificant.
Loss of hollow-bearing trees (NSWSC 2007)	Up to 2 trees with hollows will be required to be removed. Protocol recommended to minimise risk of fauna mortality during clearing and replacement nest boxes proposed.
Aggressive exclusion of birds by noisy miners (NSWSC 2013)	Currently present and dominant. Future landscaping will also support this species.
Loss and degradation of native plant and animal habitat by invasion of escaped garden plants, including aquatic plants	The increase in residences in in the study area may introduce new species of garden plants which have the potential to escape and become established.



## 9.0 EPBC Act - MNES Assessment

## 9.1. General Assessment Overview

The provisions of the EPBCA 1999 require determination of whether the proposal has, will or is likely to have a significant impact on a "matter of national environmental significance". These matters are listed and addressed in summary as follows:

- World Heritage Properties: The site is not listed as a World Heritage area nor does the proposal affect any such area.
- National Heritage Places: The site is not listed as a National Heritage Place nor does the proposal affect any such area
- 3) Ramsar Wetlands of International Significance: A Ramsar wetland does not occur on the site, nor does the proposal affect a Ramsar Wetland.
- 4) **EPBCA listed Threatened Species and Communities**: The Grey-Headed Flying Fox (Vulnerable) and Koala (Vulnerable) are known or considered potential occurrences on the site. As detailed in section 9.1 and 9.2, these species are not considered at risk of a significant impact.
- 5) **Migratory Species Protected under International Agreements**: No Migratory species is likely to be significantly affected by the proposal as assessed below.
- 6) The Commonwealth Marine Environment (CME): The site is not within the CME nor does it affect such.
- 7) **The Great Barrier Reef Marine Park:** The proposal does not affect the Great barrier Reef Marine Park.
- 8) **Nuclear Actions**: The proposal is not a nuclear action.
- 9) A water resource, in relation to coal seam gas development and large coal mining development: The proposal is not a mining development.

The proposal thus is not considered to require referral to Department of the Environment (DotE) for approval under the EPBCA.

## 9.2. Koala Referral Assessment

The habitat in the study area has been assessed using the Koala habitat assessment tool from the EPBC Act Referral Guidelines (DotE 2014). To qualify as critical habitat, it must score 5 or more. This is shown in the following table:



Table 13: Koala habitat assessment

Attribute	Score*		Reason			
Koala occurrence	1	Desktop	OEH Bionet database shows a number of the species occurring within a 2km radius of the site. EPBCA PMST report identified the Koala as 'known to occur' in the study area/locality.			
		On-ground	Diurnal search conducted on the site over two non-consecutive days. No signs of Koalas found.			
Vegetation structure	2	Desktop	AKF (2002) maps northern patch as Secondary Habitat (Class C)			
and composition	2	On-ground	Northern patch readily qualifies as Potential Koala Habitat.			
Habitat connectivity	0	Site is not part of a contiguous landscape				
Key existing		Desktop	Koala road kill recorded in locality.			
threats	1	On-ground	No evidence of Koala road kill. Generic risk of dog attack but very low risk.			
Recovery value	0	Site has located	in low value habitat with no evidence of a Koala population.			
Total	4	Site does not q	ualify as critical habitat			

<sup>\*</sup> Based upon criteria for Coastal Habitat Context.

As per the Koala habitat assessment tool, the site does not qualify as critical habitat. No further assessment is thus required, and the proposal does not require referral to the Minister.

## 9.3. Protected Species Assessments

## 9.3.1. Grey-headed Flying Fox (Vulnerable – EPBCA)

## 9.3.1.1. Factors to Be Considered for Vulnerable Species

The guidelines to assessment of significance to this Matter, define an action as likely to have a significant impact on a Vulnerable species, if it will:

- a) Lead to a long-term decrease in the size of an important population of a species, or:
- b) Reduce the area of occupancy of an important population, or:
- c) Fragment an existing important population into two or more populations, or:
- d) Adversely affect habitat critical to the survival of a species, or:
- e) Disrupt the breeding cycle of an important population, or:
- f) Modify, destroy, remove or isolate or decrease the availability or quality of habitat to the extent that the species is likely to decline, or:



- g) Result in invasive species, that are harmful (by competition, modification of habitat, or predation) to a Vulnerable species, becoming established in the Vulnerable species' habitat, or:
- h) Introduce disease that may cause a species to decline, or:
- i) Interferes substantially with the recovery of the species.

An important population is one that is necessary for a species' long-term recovery. This includes such populations as:

- Key populations either for breeding or dispersal.
- Populations that are necessary for maintaining genetic diversity, and or:
- Populations that are near the limit of the species range:

## 9.3.1.2. Assessment of Significance

This section addresses each of the previous points listed.

For the purposes of discussion, the "important population" of Grey-headed Flying Foxes is defined as that population of the species likely to depend on colonial roosts in the locality.

# a) Lead to a long-term decrease in the size of an important population (Vulnerable) or population (Endangered) of a species, or:

The proposal will result in the loss of about 2.4ha of foraging habitat for the Grey-headed Flying Fox. While this will contribute incrementally and cumulatively to the threatening processes responsible for the decline of this species, it only represents a minute fraction of foraging resources available within the range of the subject species range (eg. Khappinghat Nature Reserve). Hence given that; the site has only low carrying capacity for the Grey-headed Flying Fox; the site is not breeding habitat; and considering the ecology of the species: the impact of the loss of vegetation on site is considered insignificant to the viability of the important population.

Thus the proposal will not lead to a long-term decrease in the size of an important population of the Greyheaded Flying Fox.

# b) Reduce the area of occupancy of an important population (Vulnerable) or population (Endangered), or:

The proposal will not result in the loss of any Grey-headed Flying Fox roosting habitat, as the site is not known to be or likely to be suitable as a roost site. Foraging habitat of this species is measured in terms of hundreds of thousands of hectares (Eby 2000a, 2000b, OEH 2015b), hence the loss of the site vegetation is minimal relative to the area of occupancy.

# c) Fragment an existing important population (Vulnerable) or population (Endangered) into two or more populations, or:

The Grey-headed Flying Fox is highly mobile and known to be capable of crossing human-modified habitat. The proposal will offer no barrier to movement. Thus it will not fragment an existing important population.

Hence, the proposal will not fragment an important population.



### d) Adversely affect habitat critical to the survival of a species, or:

"Critical habitat" refers to areas critical to the survival of a species or ecological community may include areas that are necessary for/to:

- Activities such as foraging, breeding, roosting or dispersal.
- Succession.
- Maintain genetic diversity and long term evolutionary development, or
- Reintroduction of populations or recovery of the species/community.

The vegetation on site is not considered critical habitat for the Grey-headed Flying Fox due to its limited extent, ecology of the species, and the massive extent of potential habitat in nearby State Forests and OEH estate. Post-development, the remainder of the adjacent vegetation will retain the potential to support local foraging, etc, of this species, hence helping support the viability of the local population.

# e) Disrupt the breeding cycle of an important population (Vulnerable) or population (Endangered or:

The proposal is unlikely to disrupt the breeding cycle of an important population/population given that:

- The site does not represent potential breeding habitat for the subject species;
- These species have very large ranges which far exceed the site, or are unlikely to depend on the site for breeding.
- The potential for these species to occur within the study area will be retained post development;
   and
- Alternative potential habitat in the locality is extensive.

# f) Modify, destroy, remove or isolate or decrease the availability or quality of habitat to the extent that the species is likely to decline, or:

As detailed previously, the low value of the site and the degree of vegetation/habitat loss is not significant enough to affect the local population of the subject species to the point it could cause a decline of the species.

g) Result in invasive species, that are harmful (by competition, modification of habitat, or predation) to a Vulnerable and/or Endangered species, becoming established in the Vulnerable and/or Endangered species' habitat, or:

No new species that affects the Grey-headed Flying Fox is likely to be introduced as a direct result of the proposed works.

### h) Introduce disease that may cause a species to decline; or

No disease that affects the subject species is likely to be introduced as a direct result of the proposed works.



### i) Interferes substantially with the recovery of the species.

Ideally, the goal in threatened species recovery is to increase the number and extent of the threatened species, so that it is not in risk of becoming extinct. As detailed previously, the proposal will result in the modification of a relatively minute area of potential foraging habitat that is not significant enough to interfere with the recovery of the subject species.

#### 9.3.1.3. Conclusion

The proposal is not considered likely to have a significant impact on the Grey-headed Flying Fox

## 9.3.2. Migratory Species

No migratory bird species were recorded during the survey. The habitats present across the site provide marginal potential habitat for a few listed migratory species such as the Cattle Egret, Great Egret, Satin Flycatcher, Rainbow Bee-eater, White-throated Needletail and Fork-tailed Swift.

These species are collectively assessed below.

#### 9.3.2.1. Factors To Be Considered

The guidelines to assessment of significance to this Matter, define an action as likely to have a significant impact on a migratory species, if it will:

- Substantially modify (including fragmenting, altering fire regimes, altering nutrient cycles or altering hydrological cycles), destroy or isolate an area of important habitat of the migratory species, or;
- b) Result in an invasive species that is harmful to the migratory species becoming established in an area of important habitat of the migratory species, or;
- c) Seriously disrupt the lifecycle (breeding, feeding, migration or resting behaviour) of an ecologically significant proportion of the population of the species.

An important area of habitat is:

- 1) Habitat used by a migratory species occasionally or periodically within a region that supports an ecologically significant proportion of the population of the species, or:
- 2) Habitat utilised by a migratory species which is at the limit of the species range, or;
- 3) Habitat within an area where the species is declining.

#### 9.3.2.2. Assessment of Significance

This section addresses each of the previous points listed.

The site is not considered likely to constitute an *important area of habitat* on the basis of the following:

1) The site is not of sufficient extent to support an ecologically significant proportion of any of the above listed species (at most, only a small group or transient individuals). This value of the habitat is as a fraction of a significant extent of similar habitat not only in the LGA, but the North Coast Bioregion.



- 2) While some migratory species occurring in the locality may be at the limits of their range, no such species were recorded in the survey area. Additionally, similar habitat is known to occur both north and south of the LGA.
- 3) If the site was located at the limits of a species whose abundance and range is declining, it would not be considered significant as such habitat is locally abundant in the area, and habitat with greater capability occurs within 10km eg State Forest, conservation reserves, etc.

<u>In regards to point (a)</u>: The proposal does not affect important habitat (as detailed above).

<u>In regards to point (b)</u>: An invasive species is one that may become established in the habitat, and harm the migratory species by direct competition, modification of habitat, or predation. The proposal will not introduce any such invasive species, given they are currently known or likely to occur ie fox and feral cat.

<u>In regards to point (c)</u>: No disruption of the lifecycle of any migratory bird is likely as:

- Habitat affected is either only marginally suitable, and/or locally abundant.
- No significant extent of potential or known nesting/breeding habitat is affected.
- No significant extent of potential or known foraging habitat will be affected.

In view of the above, no migratory bird is considered likely to be significantly affected by the proposal.

## 10.0 Conclusion

This survey and assessment has identified that the site and wider study area is generally in a modified condition due a number of past disturbances, however still retains some known and potential values for a number threatened fauna species. These values are however limited by the condition of the site and study area habitats, and the high level of local fragmentation.

The latter is also evident in the current extent and status of EECs on site and the study area ie small remnants with low diversity due to historical clearing and pastoralism. These areas will be retained and protected within the final design of the future residential development, with appropriate stormwater treatment to minimise the risk of degradation.

The proposal will see loss of most of the habitat on site for potentially occurring threatened fauna, with habitat retained in most of the adjacent Crown road reserve and a small patch in the southern drainage reserve. Given the low value of this habitat, this is insignificant to the long term viability of any local population, and current connectivity will also largely remain as is.

Consequently, the proposal is not considered to require a Species Impact Statement, or referral to the DotE for approval under the EPBC Act 1999.



# 11.0 References

Andrews, A. (1990). Fragmentation of habitat by roads and utility corridors: A review. Aust. Zool. 26(3&4)

Australian Koala Foundation (2014). https://www.savethekoala.com/

Australian Koala Foundation (2007). **Planning Guidelines for Koala Conservation and Recovery: A Guide to Best Planning Practice**. Australian Koala Foundation, Brisbane. Website: www.savethekoala.com.au

Australian Koala Foundation (2002). **Greater Taree City Council Draft Comprehensive Koala Plan of Management. Part 1: The CKPoM**. Australian Koala Foundation, Brisbane.

Bennet, A., Kimber, S., and Ryan, P. (2000). **Revegetation and wildlife: A guide to enhancing revegetated habitats for wildlife conservation in rural environments**. Bushcare – National Projects Research and Development Program. Environment Australia, Canberra.

Bischoff, T., Lutter, H. and Debus, S. (2000). Square-tailed Kites breeding on the mid north coast of NSW. *Aust. Bird Watcher*. **18**:133-152.

Braithwaite, L.W., Turner, T. and Kelly, J. (1984). Studies on the arboreal marsupial fauna of eucalypt forests being harvested for woodpulp at Eden, NSW. III. Relationship between faunal densities, eucalypt occurrence and foliage nutrients, and soil parent materials. *Aust. Wildlife Res.* **11**:41-48.

Briggs, B. (1996). Tracks, Scats and Other Traces. Oxford University Press, Melbourne.

Brown, C.L., Hall, F., and Mill, J. (2003). **Plant conservation: approaches and techniques from an Australian perspective.** Australian Network for Plant Conservation, Canberra.

Cann, B., Williams, J. and Shields, J.M (2000). *Monitoring Large Forest Owls and Gliders After Recent Logging in Production Regrowth Forests of the Mid-North Coastal Region of NSW*. In: **Ecology and Conservation of Owls**. Newton, I., Kavanagh, R., Olsen, J. and Taylor, I. (Editors) (2002). CSIRO Publishing, Collingwood.

Churchill, S. (2008) Australian Bats. Reed-New Holland, Sydney.

Clout, M.N. (1989). Foraging behaviour of Glossy Black Cockatoos. Aust. Wildl. Res. 16: 467-73.

Cogger, H.G. (2000). Reptiles and Amphibians of Australia. Reed, Sydney.

Connell Wagner Pty Ltd (2000a). Koala Plan of Management – Coastal Area. Part A: The KPOM – Hastings Council. Connell Wagner Pty Ltd, Neutral Bay.

Connell Wagner Pty Ltd (2000b). Koala Plan of Management – Coastal Area. Part B: Resource Study – Hastings Council. Connell Wagner Pty Ltd, Neutral Bay.

Cooke, R., Wallis, R. and Webster, A. (2000). *Urbanisation and the Ecology of Powerful Owls (Ninox strenua) in Outer Melbourne, Victoria.* In: **Ecology and Conservation of Owls**. Newton, I., Kavanagh, R., Olsen, J. and Taylor, I. (Editors) (2002). CSIRO Publishing, Collingwood.

Corben, C.J. (1991). Comments on frog decline in southeast Qld. In: Report of a Workshop on Declining Frog Populations in Qld. Unpublished report to QNPWS, Brisbane.

Craig, S.A. (1985) Social Organization, Reproduction and Feeding Behaviour of a Population of Yellow-Bellied Gliders, Petaurus Australia (Marsupialia: Petauridae). *Australian Wildlife Research* **12**: 1 – 18.

Darkheart Eco-consulting Pty Ltd (2012) Cutty creek arboreal fauna crossing location and design: Herons Creek to



Stills Road, Pacific Highway upgrade.

Dadds, B. (2000). Reproductive, population and movement ecology of adult Litoria brevipalmata (Anura: Hylidae) in a heterogeneous dry eucalypt forest in southeast Queensland. Honours Thesis, Science, Griffith University.

Davey, S.M. (1984). Habitat preferences of arboreal marsupials within a coastal forest in southern NSW. pp 509-16. In: Smith, A. and Hume, I.D. (Eds) (1984). **Possums and Gliders**. Australian Mammal Society.

Deacon, J.N. and MacNally, R. (1998). Local extinction and nestedness of small mammal faunas in fragmented forest of central Victoria. *Pacific Conservation Biology* **4**: 122-131.

Debus, S. (2012). Birds of Prey of Australia: A Field Guide. CSIRO publishing, Collingwood.

Debus, S. (1994). Aspects of the Biology, Conservation and Management of the Threatened Forest Owls and Raptors in NSW. Thesis, Master of Science (Zool.), University of New England, Armidale.

Debus, S. and Czechura, G.V. (1989). The Square Tailed Kite, *Lophoictinia isura* in Victoria. *Aust. Bird. Watcher* **13**:118-123.

DECCW (2009). Draft National Recovery Plan for the Grey Headed Flying-Fox. NSW DECCW, Hurstville.

DECC (2008). Recovery Plan for the Koala (Phascolarctos cinereus). NSW DECC, Hurstville.

DECC (2007). Threatened Species Assessment Guidelines: The Assessment of Significance. NSW DECC, Hurstville.

Department of Environment and Conservation (2003) Approved Recovery Plan for the Hawks Nest and Tea Gardens Endangered Koala (Phascolarctos cinereus) Population. NSW DEC, Hurstville.

Dept of Environment (2015a). Environment Protection and Biodiversity Conservation Act – Matters of National Environment Significance Search Tool. <a href="https://www.environment.gov.au">www.environment.gov.au</a>

DoE (2015b). Species Profile and Threats Database - Homepage. <a href="www.environment.gov.au">www.environment.gov.au</a>.

Dept of Environment, Water, Heritage and the Arts (2009). *Littoral Rainforest and Vine Thickets of Eastern Australia: EPBC Act 1999 – Policy Guide 3.9.* Department of Environment, Water, Heritage and the Arts, Canberra.

Dickman, C. (1996). Overview of the Impacts of Feral Cats on Australian Native Fauna. Report prepared for the Australian Nature Conservation Agency, Canberra.

Dique, D.S., Preece, H.J., Thompson, K. and de Villiers, D.L. (2004). Determining the distribution and abundance of a regional koala population in southeast Queensland for conservation management. *Wildlife Research* **31**(<u>3</u>): 109-119.

Dique, D.S., de Villiers, D.L. and Preece, H.J. (2003). Evaluation of line transect sampling for estimating koala abundance in Pine Rivers Shire, southeast Queensland. *Wildlife Research* **30**(2): 127-135.

Dwyer, D. (1968). The biology, origin and adaptation of Miniopterus australis in NSW. Aust. J. Zool. 16: 49-68.

Dwyer, D. (1966). The population pattern of Miniopterus schreibersii in northeastern NSW. Aust. J. Zool; 14: 1073-1137.

Eby, P. (2000a). A Case for Listing Grey-Headed Flying Fox (Pteropus poliocephalus) as Threatened in NSW Under IUCN Criterion A2. In: Proceedings of a Workshop to Assess the Status of the Grey-Headed Flying Fox in NSW. Richards, G. (Ed.). Australasian Bat Society, Sydney.



Eby, P. (2000b). Low Reproductive Periods in Grey-Headed Flying Foxes Associated With a Short Period of Food Scarcity. In: Proceedings of a Workshop to Assess the Status of the Grey-Headed Flying Fox in NSW. Richards, G. (Ed.). Australasian Bat Society, Sydney.

Eby, P. (2002). Using NSW planning instruments to improve conservation and management of Grey-Headed Flying Fox (Pteropus poliocephalus) camps. In: Managing the Grey-Headed Flying Fox as a Threatened Species in NSW. Eby, P and Lunney, D. (Eds.). Royal Zoological Society of NSW, Sydney.

Ehmann, H. (1996). Green-Thighed Frog. In: Ehmann, H. (Ed.). Threatened Frogs of NSW: Habitats, Status and Conservation. Frog and Tadpole Study Group of NSW Inc.

Ford, H.A. (1993). The role of birds in ecosystems: Risks from eucalypt forest fragmentation and degradation. Pp 33-40 in: Birds and Their Habitats: Status and Conservation in Queensland. Catterall, C.P., Dricoll, P.V., Hulsman, K. Muir, D and Taplin, A. (eds). Qld Ornithological Society, Brisbane.

Garnett, S.T. and Crowley, G.M (2000). The Action Plan for Australian Birds 2000. Environment Australia Website.

Garnett, S.T., Pedler, L.P. and Crowley, G.M. (1999). The breeding biology of the Glossy Black Cockatoo, Calyptorhynchus lathamii, on Kangaroo Island, South Australia. Emu, 99: 262-279.

Gibbons, P. and Lindenmayer, D. (2002). Tree Hollows and Wildlife Conservation in Australia. CSIRO Publishing, Collingwood.

Gill, A.M., Woinarski, J.N.Z., and York, A. (1999). Australia's Biodiversity – Response to Fire: Plants, Birds and Invertebrates. Biodiversity Technical Paper No. 1. Dept. of Environment and Heritage, Canberra.

Gilmore, A. and Parnaby, H. (1994). Vertebrate fauna of conservation concern in northeast NSW forests. Northeast Forests Biodiversity Study Report No. 3e. Unpublished report, NSW NPWS.

Goldingay, R.L. and Kavanagh, R.P. (1991). The Yellow-Bellied Glider: a review of its ecology, and management considerations. In: Lunney, D. (Ed.) (1991). Conservation of Australia's Forest Fauna. Royal Zoological Society of NSW, Mosman.

Goosem, M. (2002). Effects of tropical rainforest roads on small mammals: fragmentation, edge effects and traffic disturbance. Wildl. Res. 2: 1035-3712.

Hall, L and Richards, G. (2000). Flying Foxes: Fruit and Blossom Bats of Australia. Australian Natural History Series. University of NSW, Sydney.

Harden, G.J. (Editor). Flora of NSW. Vols 1-4. NSW Press, Sydney.

Hero, J.M., Hines, H., Meyer, E., Lemckert, F. and Newell, D. (2002). AmphibiaWeb: Information on amphibian biology and conservation [web application]. http://amphibiaweb.org/. Accessed Nov 20, 2002.

Hindell, M.A. and Lee, A.K. (1990). Tree preferences of the Koala. pp117-21 In: Biology of the Koala. Ed. by A.K. Lee, K.A. Handayde and G.D. Sanson. Surrey Beatty and Sons, Sydney.

Hulm, C. (1994). The status and distribution of Miniopterus australis in northern NSW. Integrated Project, Faculty of Resource Science and Management, Southern Cross University.

Johnson, C., Cogger, H., Dickman, C. and Ford, H. (2007). Impacts of Land Clearing: The Impacts of Approved Clearing of Native Vegetation on Australian Wildlife in New South Wales. WWF -Australia Report. WWF Australia, Sydney.

Jurskis, V. and Potter, M. (1997). Koala Surveys, Ecology and Conservation at Eden. Research Paper No. 34. State



Forests, Sydney.

Jurskis, V., Rowell, D. and Ridley, D. (1994). Survey Techniques and Aspects of the Ecology of the Koala Near Eden. Research Paper No. 22. State Forests, Sydney.

Kavanagh, R.P. (2000a). Comparative diets of the Powerful Owl (Ninox strenua), Sooty Owl (Tyto tenebricosa) and Masked Owl (T. novaehollandiae) in Southeastern Australia. In: Ecology and Conservation of Owls. Newton, I., Kavanagh, R., Olsen, J. and Taylor, I. (Editors) (2002). CSIRO Publishing, Collingwood.

Kavanagh, R.P. (2000b). Conservation and Management of large forest owls in Southeastern Australia. In: Ecology and Conservation of Owls. Newton, I., Kavanagh, R., Olsen, J. and Taylor, I. (Editors) (2002). CSIRO Publishing, Collingwood.

Kavanagh, R.P. (1997). Ecology and Management of Large Forest Owls in Southeastern Australia. PhD Thesis. School of Biological Sciences, University of Sydney, Sydney.

Kavanagh, R.P. and Stanton, M.A. (2000). Response to Habitat Fragmentation by the Powerful Owl (Ninox strenua), Sooty Owl (Tyto tenebricosa) and Masked Owl (T. novaehollandiae) and Other Nocturnal Fauna in Southeastern Australia. In: Ecology and Conservation of Owls. Newton, I., Kavanagh, R., Olsen, J. and Taylor, I. (Editors) (2002). CSIRO Publishing, Collingwood.

Keith (2004). Ocean shores to desert dunes: the native vegetation of New South Wales and the ACT. NSW Department of Environment and Conservation, Sydney.

Klaphake, V. (2006). Guide to the Grasses of Sydney. Van Klaphake, Byabarra.

Klaphake, V. (2004). Key to the Commoner Species of Sedges and Rushes of the Sydney and Blue Mountains. Van Klaphake, Byabarra.

Law, B., Chidel, M. and Turner, G. (2000). The use by wildlife of paddock trees. Pacific Conservation Biology, 6: 130-143.

Law, B.S and Dickman. C.R. (1998). The use of habitat mosaics by terrestrial vertebrate fauna: implications for conservation and management. Biodiversity and Conservation 7:323-333.

Lee, A.K. and Martin, R.W. (1998). The Koala – A Natural History. NSW University Press, Kensington.

Lindenmayer, D. (2002). Gliders of Australia – A Natural History. University of NSW Press, Sydney.

Lindenmayer, D.B. (1998). The Design of Wildlife Corridors in Wood Production Forests – Forest Issues 4. NSW NPWS, Hurstville.

Lumsden, L. F., Bennett, A.F. and Silins, J.E. (2002). Location of roosts of the Lesser Long-Eared Bat (Nyctophilus geoffroyi) and Gould's Wattled Bat (Chalinobus gouldii) in a fragmented landscape in southeastern Australia. Biol. Con., 106: 237-249.

Lumsden, L.F. and Bennet, A.F.(2005). Scattered trees in rural landscapes: foraging habitat for insectivorous bats in southeastern Australia. Biol. Con. 122: 205-222.

Lunney, D., Crowther, M.S., Shannon, I. and Bryant, J.,V. (2009). Combining a map-based public survey with an estimation of site occupancy to determine the recent and changing distribution of the Koala in NSW. Wildl. Res. 36:262-273

Lunney, D. Gresser, S. O'Neill, L.E., Matthews, A. and Rhodes, J. (2007). The impact of fire and dogs on Koalas at Port Stephens, New South Wales, using population viability analysis. *Pacific Conservation Biology* **125**: 243-258.



Lunney, D., O'Neill, L, Matthews, A. and Sherwin, W. (2002). Modelling mammalian extinction and forecasting recovery: Koala at Iluka, NSW, Australia. *Biological Conservation* **106**: 101-113.

Luo, J., and Fox, B.J. (1995). Competitive effects of *Rattus lutreolus* presence on the resource use by Pseudomys gracilicaudatus. Aust. J. Ecol.. 21: 556-564.

Mackowski, C.M (1988). Characteristics of eucalypts incised by the Yellow-Bellied Glider in northeastern NSW. Aust. Mamm. 11(1) pp 1-13.

Marchant, S. and Higgins, P.J. (eds) (1990). The Handbook of Australian, New Zealand and Australian Birds. Oxford University Press, Melbourne.

Martin, R.W. and Lee, A. (1984). The Koala, Phascolarctos cinereus, The Largest Marsupial Folivore. In: Possums and Gliders. Smith, A.P. and Hume, I.D. (Eds). Australian Mammal Society, Sydney.

McAlpine, C., Bowen, M., Callaghan, J., Rhodes, J. Mitchell, D., Pullar, D. and Possingham, H. (2006). Testing alternative models for the conservation of Koalas in fragmented rural-urban landscapes. *Austral Ecology* **31**:529-544.

McIntyre, A.D. and Henry, S.R. (2000). Large Forest Owl Conservation in East Gippsland Forest Management Area, Victoria. In: Ecology and Conservation of Owls. Newton, I., Kavanagh, R., Olsen, J. and Taylor, I. (Editors) (2002). CSIRO Publishing, Collingwood.

May, S.A. and Norton, T.W. (1996). Influence of fragmentation and disturbance on the potential impact of feral predators on native fauna in Australian forest ecosystems. *Aust. Wildl. Res.* **23**: 387-400.

Menkhorst P.W. and Collier M. (1987) Diet of the squirrel glider *Petaurus norfolcensis* (Marsupialia: Petauridae), in Victoria. *Aust. Mamm.* **11**: 109-16.

Milledge, D., Palmer, C. and Nelson, J. (1991). "Barometers of Change": The distribution of large owls and gliders in montane ash forests of the Victorian Central Highlands and their potential as management indicators. In: **Conservation of Australia's Forest Fauna**. Lunney, D. (Ed.). The Royal Zoological Society of NSW, Sydney, pp. 53-65.

Noske, R.A (2008). Social Organisation and Nesting Biology of the Cooperatively Breeding Varied Sittella Daphoenositta chrysoptera in North-eastern New South Wales. Emu 98: 85-96.

NRE (2000). Powerful Owl, Ninox strenua – Action Statement No. 92. Victorian Dept Natural Resources and Environment, Melbourne.

NSW National Parks and Wildlife Service (2003b). Recovery Plan for the Yellow-Bellied Glider (Petaurus australis). NSW NPWS, Hurstville.

NPWS (2001). Threat Abatement Plan: Predation By the Red Fox (Vulpes vulpes). NSW NPWS, Hurstville.

NPWS (2000a). Threatened Species of the Lower North Coast. NSW NPWS, Hurstville.

NPWS (2000b). Threatened Species of the Upper North Coast. NSW NPWS, Hurstville.

NSW National Parks and Wildlife Service (1999a). Integrated Forest Ecosystem Classification and Mapping For Upper And Lower North East CRA Region. NSW NPWS, Coffs Harbour.

NSW National Parks and Wildlife Service (1999b). Threatened Species Management – Species Information. NPWS, Hurstville.

NSW National Parks and Wildlife Service (1995). Integrated faunal information for public lands in northeastern



#### NSW. NSW NPWS.

NSW Scientific Committee (2009a). Final Determination to list the Little Lorikeet (Glossopsitta pusilla) (Shaw, 1790), as a Vulnerable Species. www.environment.nsw.gov.au.

NSW Scientific Committee (2010a). Final Determination to list the Little Eagle (Hieraaetus morphnoides) (Gould 1841), as a Vulnerable Species. www.environment.nsw.gov.au.

NSW Scientific Committee (2010b). Final Determination to list the Flame Robin (Petroica phoenicea) Gould 1837, as a Vulnerable Species. www. environment.nsw.gov.au.

NSW Scientific Committee (2010c). Final Determination to list the Varied Sittella (Daphoenositta chrysoptera) (Latham 1802), as a Vulnerable Species. www environment.nsw.gov.au.

NSW Scientific Committee (2007a). Loss of hollow-bearing trees: final determination. www.npws.nsw.gov.au.

NSW Scientific Committee (2004a). Subtropical coastal floodplain forest of the NSW North Coast bioregion - endangered ecological community listing: final determination. www.npws.nsw.gov.au.

NSWSC (2004b). Swamp Oak Floodplain Forest of the NSW North Coast, Sydney Basin and South East Corner bioregions - endangered ecological community listing: final determination. www.npws.nsw.gov.au.

NSWSC (2004c). River-flat eucalypt forest on coastal floodplains of the NSW North Coast, Sydney Basin and South East Corner bioregions - endangered ecological community listing: final determination. www.npws.nsw.gov.au.

NSWSC (2004d). Swamp Sclerophyll Forest on Coastal Floodplains of the NSW North Coast, Sydney Basin and South East Corner bioregions - endangered ecological community listing: final determination. www.npws.nsw.gov.au.

NSWSC (2004e). Freshwater wetlands on coastal floodplains of the NSW North Coast, Sydney Basin and South East Corner bioregions - endangered ecological community listing: final determination. www.npws.nsw.gov.au.

NSWSC (2004f). Coastal saltmarsh in the NSW North Coast, Sydney Basin and South East Corner bioregions - endangered ecological community listing: final determination. www.npws.nsw.gov.au.

NSWSC (2004g). Littoral rainforest in the NSW North Coast, Sydney Basin and South East Corner bioregions - endangered ecological community listing: final determination. www.npws.nsw.gov.au.

NSWSC (2004h). Alteration to the natural flow regimes of rivers, streams, floodplains & wetlands - key threatening process declaration. www.npws.nsw.gov.au.

NSWSC (2004i). Removal of dead wood and dead trees - key threatening process declaration. www.npws.nsw.gov.au.

NSWSC (2004j). Invasion of native plant communities by exotic perennial grasses - key threatening process declaration. www.npws.nsw.gov.au.

NSWSC (2002a). Lowland rainforest on floodplain in the NSW North Coast Bioregion - endangered ecological community listing: final determination. www.npws.nsw.gov.au.

NSW Scientific Committee (2002b). Final Determination f21206g – Infection by Psittacine Circoviral (beak and feather) Disease affecting endangered psittacine species and populations. www.nwps.nsw.gov.au.

NSW Scientific Committee (2002c). Final Determination f021213s –Infection of native plants Phytophthora cinnamomi. www.nwps.nsw.gov.au.



NSWSC (2002d). Final Determination f021213s –Infection of native plants Phytophthora cinnamomi. www.npws.nsw.gov.au. Accessed 30/4/04.

NSWSC (2001a). Hooded Robin (south-eastern form) Melanodryas cucullata cucullata (Latham 1802), as a VULNERABLE SPECIES on Schedule 2 of the Act – Final Determination. Gazetted 26/10/01. www.npws.nsw.gov.au.

NSWSC (2001b). Brown Treecreeper (eastern subspecies) Climacteris picumnus victoriae (Mathews, 1912), as a VULNERABLE SPECIES on Schedule 2 of the Act – Final Determination. Gazetted 26/10/01. www.npws.nsw.gov.au.

NSWSC (2001c) Grey-Crowned Babbler (eastern subspecies), Pomatostomus temporalis temporalis (Vigors and Horsfield, 1827), as a VULNERABLE SPECIES on Schedule 2 of the Act – Final Determination. Gazetted 26/10/01. www.npws.nsw.gov.au.

NSWSC (2007). Loss of Hollow-Bearing Trees - Key Threatening Process declaration. www.npws.nsw.gov.au.

NSWSC (2001d) Final Determination - Clearing of native vegetation" as a Key Threatening Process under Schedule 3 of the TSC Act 1995. www.npws.nsw.gov.au.

NSWSC (2000a). Predation by feral cats - Key Threatening Process declaration. www.npws.nsw.gov.au.

NSWSC (2000b). Predation by the European red fox - Key Threatening Process declaration. www.npws.nsw.gov.au.

NSWSC (2000c). Human-caused climate change - key threatening process declaration. www.npws.nsw.gov.au.

NSWSC (2000d). Ecological consequences of high frequency fires - key threatening process declaration. www.npws.nsw.gov.au

NSWSC (1999). Predation by the plague minnow (*Gambusia holbrooki*) - Key Threatening Process declaration. www.npws.nsw.gov.au.

Naturecall (2014). Statutory Ecological Assessments for Proposed Tourist Facility, Coastal View Drive, Tallwoods. Unpublished report to PDA Services, Taree.

Office of Environment and Heritage (2015a). BIONET (http://wildlifeatlas.nationalparks.nsw.gov.au/wildlifeatlas)

OEH (2015b) Threatened Species. www.threatenedspecies.environment.nsw.gov.au

OEH (2015c) Regional Corridors and Key Habitats. www.environment.nsw.gov.au

Olivier, D.L. (1998). The breeding behaviour of the endangered Regent Honeyeater, Xanthomyza phrygia, near Armidale, NSW. Aust. J. Zool. 46: 153-170.

Orogen (2010). Revegetation and Improvement Management Plan: Eastern Lands, Tallwoods Village. Unpublished report prepared for TC (Tallwoods) Pty Ltd. Orogen Pty Ltd, Tuncurry.

Phillips, S. and Callaghan, J. (2011). The Spot Assessment Technique: a tool for determining localised levels of habitat use by Koalas *Phascolarctos cinereus*, Australian Zoologist. **35** (3): pp. 774-780.

Phillips, S., Callaghan, J. and Thompson, V. (2000). The tree preferences of Koalas (*Phascolarctos cinereus*) inhabiting forest and woodland communities on Quaternary deposits in the Port Stephens area, NSW. Wildl. Res. 27: pp 1-10.

Phillips, S.S. (2000a). Tree species preferences of the Koala (*Phascolarctos cinereus*) as a basis for the delineation



of management areas for recovery planning in NSW. Unpublished report for the Koala Recovery Plan.

Phillips, S.S. (2000b). Population trends and the Koala conservation debate. Conservation Biology, 14 (3): 650-659.

Port Stephens Council (2001). Port Stephens Council Comprehensive Koala Plan of Management (CKPoM) – June 2001). Prepared by Port Stephens Council with the Australian Koala Foundation.

Preston, B.J. and Adam, P. (2004a). Describing and listing threatened ecological communities under the Threatened Species Conservation Act 1995 (NSW): Part 1 – the assemblage of species and the particular area. Environmental and Planning Law Journal, 21:250-263

Preston and Adams (2004b). Describing and listing threatened ecological communities under the Threatened Species Conservation Act 1995 (NSW): Part 2 – the role of supplementary descriptors and the listing process. Environmental and Planning Law Journal, 21:372-390

Quin D.G. (1995) Population ecology of the squirrel glider (Petaurus norfolcensis). Aust. Zool.

Quin, D.G. (1993). Socioecology of the Squirrel Glider and the Sugar Glider. PhD Thesis. University of New England, Armidale.

Radle, A.L. (undated). The Effect of Noise on Wildlife: A Literature Review. University of Oregon, Eugene.

Rhind, P.C. (1996). Habitat requirements and the effects of removal during logging on the marsupial Brushtailed Phascogale in Western Australia. The Western Australian Naturalist, 21: 1-22.

Rhind, S. (1998). Ecology of the Brushtailed Phascogale in Jarrah Forest of south-western West Australia. PhD Thesis, Murdoch University, Perth, W.A.

Richards, G.C. (1991a). Forest bat conservation: Do we know the problems and solutions? In: Conservation of Australia's Forest Fauna. Lunney, D. (Ed). Royal Zoological Society of NSW.

Royal Botannical Gardens. Plantnet website (www.plantnet.rbgsyd.nsw.gov.au/search)

Scotts, D. (2002) editor. Key Habitats and Corridors for Forest Fauna of North-East NSW: A regional landscape to focus conservation, planning, assessment and management. NSW NPWS, Hurstville.

Simpson, K. and Day, N. (1996). Field Guide to the Birds of Australia. Viking, Sydney.

Smith A.P. and Murray M. (2003) Habitat requirements of the Squirrel Glider on the New South Wales central coast. Wild. Res. 30: 291-301.

Smith, M. (2002). Management of Roost Sites of the Grey-Headed Flying Fox (Pteropus poliocephalus) on the north coast of NSW: A National Parks and Wildlife Perspective. In: b. Eby, P and Lunney, D. (Eds.). Royal Zoological Society of NSW, Sydney.

Soderquist, T.R., Lowe, K.W., Loyn, R.H and Price, R. T. (2000). Habitat quality of Powerful Owl territories in the box-ironbark forests of Victoria, Australia. Proceedings of International Owl Conference. Canberra, 2000.

Soderquist, T.R., Traill, B.J., Faris, F. and Beasley, K. (1996). Using nest boxes to survey for the Brushtailed Phascogale. Victorian Naturalist, 113: 256-261.

Strahan, R and Van Dyck, S. (Eds) (2008). Complete Book of Australian Mammals. Reed New Holland Publishing, Sydney.

Swan, G., Shea, G. and Sadlier, R. (2004). Field Guide to the reptiles of NSW, New Holland Sydney.



Thompson, B. (2002). Australian Handbook for the Conservation of Bats in Mines and Artificial Cave-Bat Habitats. Australian Centre for Mining Environmental Research.

Tidemann, C. R. (2002). Sustainable management of the Grey Headed Flying Fox Pteropus poliocephalus. In: Managing the Grey-Headed Flying Fox as a Threatened Species in NSW. Eby, P and Lunney, D. (Eds.). Royal Zoological Society of NSW, Sydney.

Traill, B.J. and Coates, T.D. (1993). Field observations on the Brushtailed Phascogale (Phascogale tapoatafa). Aust. Mam. 16: pp61-65

Travers Ecology & Bushfire (2014). Proposed Residential Development – Flora and Fauna Assessment Update for Lot 612 DP 1160096, Blackhead Road, Hallidays Point. Unpublished report to Coastplan Consulting Pty Ltd, Forster.

Travers Ecology & Bushfire (2004). Proposed Residential Development – Flora and Fauna Assessment for Lot 612 DP 1160096, Blackhead Road, Hallidays Point. Unpublished report to Coastplan Consulting Pty Ltd, Forster.

Troedson A.L. & Hashimoto T.R. (2008). Coastal Quaternary Geology – north and south coast of NSW. Geological Survey of New South Wales, Bulletin 34.

van der Ree, R. (2002) The population ecology of the squirrel glider(Petaurus norfolcensis) within a network of remnant linear habitats. PhD Thesis. School of Ecology and Environment, Deakin University, Victoria.

van der Ree, R., Soderquist, T. and Bennet, A.F. (2001). Home range use by the Brushtailed Phascogale (Phascogale tapoatafa) in high quality, spatially limited habitat. Wildl. Res. 28: pp 517-525

Watson, J., Watson, A., Paull, D. and Freudenberger, D. (2003). Woodland fragmentation is causing the decline of species and functional groups in southeastern Australia. Pacific Conservation Biology 8: 261-70.

Van der Ree, R., Clarkson, D.T., Holland, K, Gulle, N. Budden, M (2008). Review of Mitigation Measures Used to Deal With the Issues of Habitat Fragmentation. Report for Dept of Environment, Water, Heritage and the Arts, Canberra.

White, A.W. and Burgin, S. (2004). Current status and future prospects of reptiles and frogs in Sydney's urban-impacted bushland reserves. In: Urban Wildlife- more than meets the eye. Lunney, D. and Burgin, S. (eds). NSW Royal Zoological Society of NSW, Sydney.

World Wildlife Fund (2002). Threatened Species Network Fact Sheets: Brushtailed Phascogale and Spotted-Tailed Quoll. www.wwf.org.au. Accessed 21/11/02.

#### **Land and Environment Court Citations:**

CBD Prestige Holdings Pty Ltd v Lake Macquarie City Council [2005] NSWLEC 367

Dazdon Pty Ltd v Ku-ring-gai Council [2009] NSWLEC 1147

Gales Holdings Pty Limited v Tweed Shire Council [2008] NSWLEC 209

Motorplex (Australia) Pty Limited v Port Stephens Council [2007] NSWLEC 74.

Murlan Consulting Pty Limited v Ku-ring-gai Council [2007] NSWLEC 374



# Appendix 1: TSC Act – Seven Part Test Eligibility

## **A1.0 Potential Occurrence Assessment**

The following tables are used as a summary to address threatened species (as detailed below) in terms of potential occurrence, and likelihood of being significantly affected by the proposal, and hence requiring formal 7 Part Test assessments. Threatened species have been assessed if it is:

- Recorded on-site;
- Not recorded on site, but recorded within a 10km radius (the locality), and may occur to some degree on-site or in the study area (land within 100m of site) due to potential habitat, key habitat component, etc;
- Not recorded in the locality as yet, but recorded in the bioregion, and thus may occur in the locality, and possibly to some extent, may occur on the site, due to potential habitat.

The "habitat requirements" column is derived from the previously listed references. Likelihood of occurrence is based on the probability of occurrence in terms of:

- Habitat extent (eg sufficient to support an individual or the local population; comprises all of home range; forms part of larger territory, etc); quality (ie condition, including an assessment of threats, historical land uses on and off-site, and future pressures); interconnectivity to other habitat; and ability to provide all the species life-cycle requirements (either the site alone, or other habitat within its range);
- Occurrence frequency (ie on-site resident; portion of larger territory; seasonal migrant or transitory opportunist and thus when and how often, etc)
- Usage ie breeding or non-breeding; opportunistic foraging (eg seasonal, migratory or opportunistic); marginal fringe of core range; refuge; roosts; etc.

An indicative 1-5 scale used by the author to indicate the likelihood of the species to potentially occur in the habitat on the study sites (if they have not been recorded in the locality) is as follows:

- 0: Unlikely (<1% probability) no potentially suitable habitat; too disturbed; or habitat is very poor. No or few records in region or records/site very isolated eg by pastoral land, urbanisation, etc.
- 1: Low (1-10%)- few minor areas of potential habitat; highly modified site/habitat; or few habitat parameters present, but others absent or relatively insignificant (sub-optimum habitat). Usually very few records in locality.
- 2: Fair (11-25%) some significant areas of potential habitat, but some habitat parameters limited. Potential for occasional foraging eg from nearby more optimal areas or known habitat. Records at least within 10-15km radius of site.
- 3: Good (26-50%) significant abundance of habitat parameters/areas of habitat, and more locally eg adjacent. Potential part of larger territory, but probably unable to support breeding in isolation. Recorded within 10km in similar habitat/environs.
- 4: *Moderate* (51-75%) quite good potentially suitable habitat on and adjacent to the site, and/or good quality and abundance of some vital habitat parameters. Records within <10km, or



adjacent to site, or adjacent to high quality habitat where species likely to occur.

• 5: *High* (>75%) - very good to optimum habitat occurring on or adjacent to the site (support breeding pair or population). Recorded within 5-10km of site in same or similar habitat.

The "Assessment of Significance" column is based on consideration of the habitat on-site, likelihood of occurrence, and consideration of the DECC guidelines for assessment under the 7 Part Tests (DECC 2007). Recognising that some species with very large ranges or varying tolerances to habitat modification, some species which may have low potential to occur in the study area and will obviously not be significantly affected by the proposal will not be formally assessed to avoid production of superfluous information. Rather these species are assessed in the final column with justification for this assessment. However, recognising that significance is open to interpretation, the decision on whether a species is formally assessed or not by the 7 Part Tests in this assessment is based on the following rules:

- a) If there is *any* justifiable risk, based on consideration, of a significant impact as a result of direct or indirect impacts, a 7 Part Test is required (ie the Principle of Uncertainty is applied).
- b) Any threatened species recorded on-site or in the study area, or of at least fair chance of occurrence on-site in terms of potential habitat, is <u>automatically</u> selected for the 7 part Tests, unless the proposal has no effect (justification provided).



# A1.1 Flora

Searches of relevant literature and databases (OEH Bionet 2014a) found records of 8 threatened flora species in the locality. In the table below, these species are evaluated for their potential to occur on the site; significance of the proposal to this potential occurrence; and thus eligibility/requirement for Seven Part Test assessment.

Table 14: Eligibility for Seven Part Test Assessment - Flora

Species	TSC Act	EPBC Act	Habitat Requirement	No. of records	Likelihood of Occurrence and Impact Significance	7 Part Test Required?
Allocasuarina defungens	E	E	A straggly oak about 2m high with blue-green foliage found in heath on sand (sometimes clay and sandstone soils), and swamp sclerophyll forest margins. This plant has been recorded in at Limeburners Creek Nature Reserve. Recorded on Hastings LGA, Kempsey, Bare Point, Coffs Harbour, Greater Taree City Council LGA, Bulahdelah and Camden Haven databases	22	Recorded in the locality, however the site/study area did not contain suitable habitat for this species and it was not found. It is not considered a potential occurrence.	NO
Asperula asthenes	V	V	A herb found in damp sites along riverbanks and similar areas, typically from Taree to Bulahdelah, but has been recently found in the Kempsey LGA.	4	Recorded in the locality. Thorough search of dams failed to detect. Given habitat modification and disturbances, , however the site/study area did it is not considered a potential occurrence.	NO
Cynanchum elegans	Е	Е	A twiner occurring predominately in dry rainforest, littoral rainforest and the ecotone between dry rainforest and open forest, however it has been found in the Manning Valley and Hastings in Open Forest types on specific geologies eg limestone and serpentine respectively (Garry Germon pers. comm. 2004, personal observations). It occurs on a variety of lithology's and soil types. It has been found between the altitudinal ranges of 0 to 600 metres ASL and rainfall >760mm annually (NPWS 1999).	9	Recorded in the locality, however the site/study area did not contain suitable habitat for this species and it was not found. It is not considered a potential occurrence.	NO



Statutory Ecological Assessment | Proposed Residential Estate, Blackhead Rd, Halliday's Point | September 2015

Species	TSC Act	EPBC Act	Habitat Requirement	No. of records	Likelihood of Occurrence and Impact Significance	7 Part Test Required?
Lindernia alsinoides	E	-	Diffuse or erect annual herb to 15 cm high growing in swampy sites in sclerophyll forest and coastal heath. Distributed north from Bulahdelah. LGA records include Great Lakes, Taree, Coffs Harbour, Clarence Valley and Richmond Valley.	3	Recorded in the locality, however the site/study area did not contain suitable habitat for this species and it was not found. It is not considered a potential occurrence.	NO
Senna acclinis	E	-	Grows on the margins of subtropical, littoral and dry rainforests.	2	Recorded in the locality, however the site/study area did not contain suitable habitat for this species and it was not found. It is not considered a potential occurrence.	NO

A number of other species (see table below) are known or considered potential occurrences within the locality. However due to a number of factors, these species were not considered potential occurrences on site. Thus the proposal is not considered to have a significant impact on the viability of any local population of the subject species and Seven Part Test evaluation was not required.



Table 15: Threatened flora unlikely to occur

Preferred Habitat	Species	Site considered unsuitable habitat	Disturbance history likely to have excluded this species	Lack of local records
	Acacia ruppii	Χ	Χ	X
	Ancistrachne maidenii	X		Х
	Angophora inopina	X		X
	Angophora robur	X		X
	Babingtonia prominens	X		X
Dry Sclerophyll Open Forest Woodland	Banksia conferta subsp. Conferta	X		X
	Bertya sp.(Chambigne NR, M Fatemi 24)	X		Х
	Bertya ingramii	X		X
	Bertya sp. Cobar-Coolabah	X		X
	Boronia hapalophylla	X		X
	Caesia parviflora var. minor	X	X	X
	Chiloglottis anaticeps	X		X
	Diuris venosa	X	X	X
	Diuris disposita	X		X



Preferred Habitat	Species	Site considered unsuitable habitat	Disturbance history likely to have excluded this species	Lack of local records
	Diuris pedunculate	X	Х	Х
	Diuris praecox	X	X	Х
	Dillwynia tenuiflora		X	X
	Eucalyptus glaucina	X		X
	Eucalyptus tetrapleura	X	X	X
	Grevillea banyabba	X		X
	Grevillea beadleana	X		X
	Grevillea caleyi	X	X	X
	Grevillea quadricuada	X		X
	Hakea trineura	X		X
	Hibbertia superans	X		X
	Leucopogon confertus	X		X
	Lindsaea incisa	X		X
	Macrozamia johnsonii	X		X
	Melichrus hirsutus	X		X



Preferred Habitat	Species	Site considered unsuitable habitat	Disturbance history likely to have excluded this species	Lack of local records
	Olax angulata	X		X
	Philotheca obovatifolia	X		X
	Polygala linariifolia	X		X
	Corybas dowlingii	Х		X
	Dracophyllum macranthum	X		X
	Acacia chrysotricha	X	X	X
	Acronychia littoralis	X		X
Rainforest Wet Sclerophyll	Acalypha eremorum	X	X	X
Forest Riparian	Amorphospermum whitei	X		X
	Archidendron hendersonii	X		X
	Arthraxon hispidus	X		X
	Arthropteris palisotii	X		X
	Boronia umbellata	X		X
	Calophanoides hygrophiloides	X		X
	Corynocarpus rupestris subsp. rupestris	X		×



Preferred Habitat	Species	Site considered unsuitable habitat	Disturbance history likely to have excluded this species	Lack of local records
	Dendrocnide moroides	Х		Х
	Desmodium acanthocladum	X		Х
	Diospyros mabacea	X		X
	Diploglottis cambelli	X		Χ
	Eidothea hardeniana	X		X
	Endiandra floydii	X		X
	Endiandra hayesii	X		X
	Eucalyptus tetrapleura	X	X	X
	Gingidia montana	X		X
	Grammitis stenophylla	X		X
	Grevillea guthrieana	X	X	X
	Haloragis exalata subsp. velutina.	X		X
	Harnieria hygrophiloides	X		X
	Lindsaea brachypoda	X		X
	Macadamia tetraphylla	X		Х



Preferred Habitat	Species	Site considered unsuitable habitat	Disturbance history likely to have excluded this species	Lack of local records
	Marsdenia longiloba	X	X	Х
	Melaleuca groveana		X	X
	Olearia flocktoniae	X	X	X
	Peristeranthus hillii	X	X	X
	Phyllanthus microcladus	X		X
	Plectranthus nitidus	X		X
	Psilotum complanatum	X		X
	Quassia sp. Moonee Creek	X		X
	Sarcochilus dilatatus	X		X
	Sarcochilus fitzgeraldii	X		X
	Sarcochilus hartmannii	X		X
	Siah's Backbone (Streblus pendulinus/brunonianus)		X	X
	Syzygium paniculatum	X	X	
	Tinospora smilacina	X		X
	Tinospora tinosporoides	X		Х



Preferred Habitat	Species	Site considered unsuitable habitat	Disturbance history likely to have excluded this species	Lack of local records
	Triplarina imbricata (formerly Baeckea camphorata)	X	X	X
	Tylophora woolsii	X		X
	Typhonium sp. aff. brownii	X		X
	Oberonia titania	X		X
	Dendrobium melaleucaphilum	X	X	X
Swamp Forest	Uromyrtus australis	X		X
Aquatic Freshwater	Maundia triglochinoides	X		X
Wetland Estuarine	Alexfloydia repens	X		X
	Cyperus aquatilis	X		X
	Eleocharis tetraquetra	X		X
	Melaleuca biconvexa	X	X	X
	Melaleuca tamariscina ssp irbyana	X		X
Heathland Shrubland	Sophora tomentosa subsp. australis	X		X
Grasslands	Allocasuarina simulans	Х	Х	



Preferred Habitat	Species	Site considered unsuitable habitat	Disturbance history likely to have excluded this species	Lack of local records
	Babingtonia silvestris	Х		Х
	Centranthera cochinchinensis	X		X
	Chamaesyce psammogeton	X		X
	Diuris sp. aff. chrysantha	Χ		X
	Genoplesium littorale	X	X	
	Phaius australis	X		X
	Rotala tripartita	X		X
	Elyonurus citreus	Х		X
	Eucalyptus approximans	Х		X
	Glycine clandestina (Broad leaf form)	X		X
	Pimelea spicata	Х	Х	X
	Rutidosis heterogama	Х		X
	Zieria prostrata	Х		X
Various Habitats,	Pultenaea maritima	Х		X
Miscellaneous, Other	Cryptostylis hunteriana	Х	Х	



Preferred Habitat	Species	Site considered unsuitable habitat	Disturbance history likely to have excluded this species	Lack of local records
	(Leafless Tongue Orchid)			
	Galium australe	X	X	X
	(Tangled Bedstraw)			
	Zieria prostrata	X		X
	Hibbertia hexandra		X	X
	Neoastelia spectabilis	X		X
	Zieria lasiocaulis	X		X
	Kennedia retrorsa	X		Х
	Tetratheca juncea	X	X	Х
	Prostanthera spinosa	X		Х
	Senecio spathulatus	X		Х
	Styphelia perileuca	X		X



# A1.2 Fauna

As previously noted, a number of threatened fauna have been recorded in the locality, and a number of others are considered potential occurrences. In the table below, these species are evaluated for their potential to occur on the site; significance of the proposal to this potential occurrence; and thus their eligibility/requirement for Seven Part Test assessment.

Table 16: Eligibility for Seven Part Test Assessment - Fauna

Animal Group	Common Name (Scientific Name)	Local Records	Legal Status	Habitat/Ecology Profile	Likelihood Of Occurrence? Risk of Significant Impact? Seven Part Test Required?
BIRDS	Glossy Black Cockatoo (Calyptorhynchus lathamii)	13	V-TSC Act	Dry sclerophyll forest and woodland containing Allocasuarina and Casuarina, and large tree hollows. Preferred regional forage species are A. littoralis and A. torulosa. Requires sufficient extent of forage within home range to support breeding. Breeds Mar-Aug, takes 90 days to hatch and fledge (Lindsey 1992).	No Allocasuarina onsite – limited in adjacent road reserve, offering only short term forage as minute part of local range which would be centred in larger forest remnants. Only low potential to occur for short term foraging – no potential to nest. No risk of significant impact, but could be deterred by human presence - <b>7 part test required</b> to evaluate.
	Brown Treecreeper (Climacteris picumnus) eastern subspecies	0	V-TSC Act	Medium-sized insectivorous bird occupying eucalypt woodlands, particularly open woodland lacking a dense understorey. Sedentary and nests in tree hollows within permanent territories, breeding in pairs or communally in small groups (Noske 1991). Birds forage on tree trunks and on the ground amongst leaf litter and on fallen logs for ants, beetles and larvae (Noske 1979). Distributed through central NSW on the western side of the Great Dividing Range and sparsely scattered to the east of the Divide in drier areas such as the Cumberland Plain of Western Sydney, and in parts of the Hunter,	Site and study habitat is largely unsuitable due fragmentation, and not recorded in locality. Unlikely to occur.  No risk of impact, hence 7 Part Test not required.



Animal Group	Common Name (Scientific Name)	Local Records	Legal Status	Habitat/Ecology Profile	Likelihood Of Occurrence? Risk of Significant Impact? Seven Part Test Required?
				Clarence, Richmond and Snowy River valleys, Coffs Harbour and Great Lakes Shire.	
	Powerful Owl (Ninox strenua)	5	V-TSC Act	Wet and dry sclerophyll forests. Nests in tree hollows. Requires high diversity and abundance of medium-sized arboreal prey. Very large territory (500-5000ha).	Site and adjacent land contains only very marginal potential foraging habitat limited to small area of woodland and forest with likely low potential prey species abundance and diversity, within a semi-urbanised context. No nesting hollows in study area. At best very low chance of occurrence in study area using as marginal fringe of territory based in large body of forest to the northwest, or moving across wider fragmented landscape.  Proposal unlikely to impact given limited habitat loss and extent of higher quality habitat in locality. No loss of potential nest trees or risk of prey impacts. Seven Part Test undertaken as low chance of occurrence.
	Masked Owl (Tyto novaehollandiae)	3	V-TSC Act	Eucalypt forest and woodlands with sparse understorey. Nests in tree hollows. Requires high diversity and abundance of prey 200-600g weight. Large territory.	As for Powerful Owl. Seven Part Test required.
	Barking Owl (Ninox connivens)	0	V-TSC Act	Well-forested hills and flats, eucalypt savannah (especially), and riverine woodland in coastal and subcoastal areas. Prefers hunting in more open country for mammals (rabbits, rats, mice, small bats and small marsupials) and birds (small up to Frogmouths and	Potential habitat in study area but not recorded locally, and very sparse distribution, hence unlikely to occur.  No risk of impact, hence 7 Part Test not required.



Anima	al Group	Common Name (Scientific Name)	Local Records	Legal Status	Habitat/Ecology Profile	Likelihood Of Occurrence? Risk of Significant Impact? Seven Part Test Required?
					Magpies). Large territories. Nest in hollows.	
		Sooty Owl ( <i>Tyto tenebricosa</i> )	1	V-TSC Act	Rainforest and tall, moist, diverse eucalypt forest. Roosts in dense foliage, tree hollows & caves/overhangs. Nests in hollow in tall forest tree. Requires high diversity and abundance of medium-sized arboreal and/or terrestrial prey. Large territory.	Suitable habitat for this species does not occur in the study area. Recorded in the locality however unlikely to occur on site.  No risk of impact, hence 7 Part Test not required.
		Little Lorikeet ( <i>Glossopsitta</i> <i>pusilla</i> )	3	V-TSC Act	Gregarious, usually foraging in small flocks, often with other species of lorikeet feeding primarily on nectar and pollen in the tree canopy, particularly on profusely-flowering eucalypts, but also on a variety of other species including, melaleucas and mistletoes. Mostly occurs in dry, open eucalypt forests and woodlands. They have been recorded from both old-growth and logged forests in the eastern part of their range, and in remnant woodland patches and roadside vegetation on the western slopes.	The site and study area may offer some broadly suitable foraging habitat for the species, along with a couple of suitable nesting hollows. Considered at best low chance of occurrence as part of a wider foraging range, with competition for hollows likely to prevent breeding.  Proposal will see some removal of potential habitat and nesting hollows, however this loss is negligible in the context of the remaining higher quality habitat in the locality. <b>7 Part Test required</b> as potential to occur.
		Swift Parrot (Lathumus discolor)	0	E-TSC Act, E-EPBC Act	Breeds in Tasmania and winters on mainland, from Victoria to southern Queensland. Feeds mostly on pollen and nectar of winter flowering eucalypts and banksias, but also on fruit, seeds, lerps and insect larvae (Schodde and Tideman 1990). Favoured species are E. robusta, Corymbia gummifera, E. globulus, E. sideroxylon, E. leucoxylon, E. labens, E.	Some preferred forage species present but only single local record in locality. Considered unlikely chance of occurrence due to extreme rarity and competition with common and aggressive native conspecifics.  No risk of impact and unlikely to occur, hence 7 Part



Animal Group	Common Name (Scientific Name)	Local Records	Legal Status	Habitat/Ecology Profile	Likelihood Of Occurrence? Risk of Significant Impact? Seven Part Test Required?
				ovata, E. tereticornis, C. maculata, Banksia serrata and B. integrifolia. In coastal NSW, Swamp Mahogany, Spotted Gum and Bloodwood forests are important foraging habitats and larger trees may be selected. Disperse according to changing local food resources.	Test not required
	Varied Sittella (Daphoenositta chrysoptera)	2	V-TSC Act	Sedentary and inhabits most of mainland Australia except the treeless deserts and open grasslands, with a nearly continuous distribution in NSW from the coast to the far west (Higgins and Peter 2002; Barrett et al. 2003). It inhabits eucalypt forests and woodlands, especially rough-barked species and mature smooth-barked gums with dead branches, mallee and Acacia woodland. Feeds on arthropods gleaned from crevices in rough or decorticating bark, dead branches, standing dead trees, and from small branches and twigs in the tree canopy. It builds a cup-shaped nest of plant fibres and cobweb in an upright tree fork high in the living tree canopy, and often re-uses the same fork or tree in successive years.	Unlikely to occur due to isolation, lack of understorey cover and site exposure.  Proposal will not affect potential habitat in study area and species unlikely to occur on site. No risk of impact, hence 7 Part Test not required.
	Square-tailed Kite ( <i>Lophoictinia isura</i> )	4	V-TSC Act	Open forests and woodlands in coastal and sub-coastal areas. Forages low over, or in, canopy for eggs, nestlings, passerines, small vertebrates and invertebrates. Large home range (>100km2). Observed foraging in residential areas of Port Macquarie. Large stick nest in high fork of living tree. Breeds July-December. Lays 2-3 eggs with 1-2 birds fledging after	Site and study offers some generic potential foraging habitat and potential nest trees. Considered moderate to high chance of occurrence foraging at some stage in study area as recorded within 1km.  Proposal will see given limited foraging habitat loss considered low significance given extent of higher



Animal Group	Common Name (Scientific Name)	Local Records	Legal Status	Habitat/Ecology Profile	Likelihood Of Occurrence? Risk of Significant Impact? Seven Part Test Required?
				100days. Appears to be adapting to an abundance of passerines in well-vegetated outer fringes of cities. Probably migrates to northern Australia in winter. (Debus 1998, NSW NPWS 2000).	quality habitat in nearby forest. Impact clearly insignificant but 7 Part Test required as potential to occur.
	Little Eagle (Hieraaetus morphnoides)	0	V-TSC Act	Occupies habitats rich in prey within open eucalypt forest, woodland or open woodland, sheoak or acacia woodlands and riparian woodlands of interior NSW are also used (Marchant and Higgins 1993; Aumann 2001a). For nest sites it requires a tall living tree within a remnant patch, where pairs build a large stick nest in winter and lay in early spring. It eats birds, reptiles and mammals, occasionally adding large insects and carrion (Marchant and Higgins 1993; Aumann 2001b; Debus et al. 2007). It is distributed throughout the Australian mainland excepting the most densely forested parts of the Dividing Range escarpment (Marchant and Higgins 1993). It occurs as a single population throughout NSW.	As for Square-tailed Kite however no records in the locality. Occurrence considered unlikely, or at best very low. Given minimal impacts on prey and no nest sites impacted, impact clearly incapable of being insignificant hence 7 part test not required to qualify.
	Spotted Harrier (Circus assimilis)	0	V-TSC Act	Occurs in grassy open woodland including acacia and mallee remnants, inland riparian woodland, grassland and shrub steppe (e.g. chenopods) (Marchant and Higgins 1993). It is found mostly commonly in native grassland, but also occurs in agricultural land, foraging over open habitats including edges of inland wetlands. The species builds a stick nest in a tree and lays eggs in spring (or sometimes autumn), with young remaining	Some broadly generic potential habitat but low prey abundance and no local records – more likely to occur in upper hinterland. Unlikely to occur.  No risk of impact, hence 7 Part Test not required.



**Likelihood Of Occurrence? Risk of Significant Common Name** Legal Local Impact? **Animal Group Habitat/Ecology Profile** (Scientific Name) **Status** Records **Seven Part Test Required?** in the nest for several months. Diet includes terrestrial mammals, birds and reptiles, occasionally large insects and rarely carrion (Marchant and Higgins 1993). Many of the remaining key prey species (e.g. terrestrial grassland birds such as quail, button-quail, pipits, larks and songlarks) require ground cover and are sensitive to habitat degradation from grazing (Marchant and Higgins 1993). Various forested habitats with preference for dense Site and study area habitat too disturbed, V-TSC Spotted-tail Quoll forests. Requires tree hollows, hollow logs or caves for fragmented and no potential denning habitat. Act. nesting. Large home range (>500ha) and may move Considered unlikely chance of occurrence. No risk (Dasyurus E-EPBC maculatus) over several kilometres in a few days. Tends to follow of significant impact hence 7 Part Tests not Act drainage lines. undertaken. Range of forest habitats but prefers drier sclerophyll Study area has some generically suitable habitat for this species however is highly exposed and isolated. forest with sparse ground cover. Forages on large Brushtailed Recorded in loosely connected habitat <1.5km east rough-barked trees for small fauna, also utilises Phascogale V-TSC **MAMMALS** eucalypt nectar. Rests in tree hollows, stumps, bird though and considered at best a low chance of 10 (Phascogale Act nests. Requires tree hollows for nesting. (NPWS, 2000) occurrence foraging in study area. tapoatafa) Breeds May-July. Occupies territory of 20-100ha. Has Proposal has only limited impact however low been recorded in swamp forest. potential to occur hence Seven Part Test required. Moist and dry tall mature eucalypt forest and woodland. Study area too modified and isolated from large Yellow-bellied V-TSC Requires mature hollow-bearing trees, winter-flowering stands of forest. No proximate records. Unlikely to 0 Glider Act eucalypts, suitable sap-feeding eucalypt species and a occur hence 7 Part Test not required. (Petaurus australis) mosaic of forest types (NPWS 1999). Sap trees utilised



Animal Group	Common Name (Scientific Name)	Local Records	Legal Status	Habitat/Ecology Profile	Likelihood Of Occurrence? Risk of Significant Impact? Seven Part Test Required?
				include: <i>E. propinqua, E. tereticornis, E. microcorys,</i> & <i>E. resinifera</i> (NPWS 2000). Home range of 30-65ha (NPWS 1999).	
	Squirrel Glider ( <i>P. norfolcensis</i> )	7	V-TSC Act	Dry, open forest and woodland, and occasionally wet eucalypt and rainforest. Most common in floriferous sub-coastal and coastal forests with winter flowering trees and shrubs and some smooth barked eucalypts. Most commonly recorded along the coastal margin where Banksias dominate the understorey. Home range 0.6-9ha, family groups of 2-10 (NSW NPWS 1999).	Study area has some generically suitable habitat for this species however is highly exposed and isolated. Lack of preferred understory and poor local connectivity to source habitat. Recorded in loosely connected habitat to the southwest and considered at best a very low potential to occur on the site.  Proposal has only limited impact however low potential to occur and some further fragmentation, hence Seven Part Test required.
	Grey-headed Flying Fox ( <i>Pteropus</i> poliocephalus)	21	V-TSC Act, V-EPBC Act	Nomadic frugivore and nectivores on rainforest, eucalypt, <i>Melaleuca</i> and <i>Banksia</i> . Recorded flying up to 45km from roost (generally max. of 20km). Roosts colonially with short term individual or small groups. Spring or Summer roosts are maternity sites. Dependent on winter flowering species eg E. robusta and E. tereticornis.	Eucalypts and other trees on site offer generic foraging habitat. Very high change of occurrence.  Minor loss of habitat considered insignificant relative to range. No risk of significant impact, however Seven Part Test required as potential to occur.
	Yellow-bellied Sheathtail Bat (Saccolaimus flaviventris)	0	V-TSC Act	Ecology poorly known. Found in almost all habitats, particularly wet and dry sclerophyll forests and woodlands below 500m altitude, and also open woodland, Acacia shrubland, mallee, grasslands and desert. Roosts mainly in tree hollows, but also under	Site/study area has some generically suitable structure for foraging, but is somewhat isolated from larger tracts of forest and limited in extent. Not recorded in locality. Roosting would be limited by



Animal Group	Common Name (Scientific Name)	Local Records	Legal Status	Habitat/Ecology Profile	Likelihood Of Occurrence? Risk of Significant Impact? Seven Part Test Required?
				bark, under roof eaves and in other artificial structures. Fast flying species, believed to forage above the canopy or closer to the ground in open areas. Insectivorous. May be Summer migrant.	competition with conspecific bats and birds.  Proposal has only limited impact however low potential to occur and some further fragmentation, hence Seven Part Test required.
	Eastern False Pipistrelle ( <i>Falsistrellus</i> tasmaniensis)	1	V-TSC Act	Occupies sclerophyll forest from the Great Dividing Range to the coast, typically wet tall forest at high elevations and is more common in northern NSW. It may migrate to coastal areas in Winter. Roosts typically in tree hollows, but also in caves, buildings. Roosts as single sex colonies of 3-36 bats. Forages in and below tree canopy on moths, beetles, bugs, flies & ants, up to 12km from roost site. Breeds in Summer (Churchill 1998, Smith et al 1995).	Study area is not preferred habitat for this species – prefers more extensive tracts of forest. Only single record in locality.  Proposal will have negligible impact and unlikely to occur, hence 7 Part Tests not required.
	Eastern Cave Bat (Vespadelus troughtoni)	0	V-TSC Act	Rare and poorly known bat. Cave dwelling bat roosting in small (5-50) to large (500) groups in sandstone overhang caves, boulder piles, mines, tunnels and sometimes buildings. Tend to roost in well lit portions of caves in avons, domes, cracks and crevices. Occasionally found along cliff lines in wet eucalypt forest and rainforest on the coast and dividing range, but extend into drier forest on western slopes.	Study area contains some generic potentially suitable foraging habitat however not recorded locally and no potential roosting habitat in study area which is a key limitation. Unlikely chance of occurrence.  No risk of impact and unlikely to occur. Seven Part Test not required.
	Little Bent-wing Bat ( <i>Miniopterus</i>	2	V-TSC Act	Forages above and below canopy of well-forested areas. Roosts in old buildings, caves, mines etc.	Site/study area may provide generic foraging habitat and non-breeding roosts in hollow-bearing trees.  Moderate chance of occurrence most likely foraging



Animal Group	Common Name (Scientific Name)	Local Records	Legal Status	Habitat/Ecology Profile	Likelihood Of Occurrence? Risk of Significant Impact? Seven Part Test Required?
	australis)			Dependent on nursery caves and communal roosts.	as small part of local seasonal range.  Proposal has only limited impact however moderate potential to occur and some further fragmentation, hence Seven Part Test required.
	Eastern Bent-wing Bat (M. schreibersii oceanensis)	4	V-TSC Act	Habitat generalist - forages above well-forested areas. Roosts in old buildings, caves, mines etc. Dependent on nursery caves and communal roosts.	As for Little Bent-wing Bat. Seven Part Test required.
	Greater Broad- nosed Bat (Scoteanax rueppellii)	1	V-TSC Act	Forages over range of habitats including rainforests and moist forests, but prefers ecotones between riparian forest, woodland and cleared land. Requires sparse understorey and will forage over water. Roosts in tree hollows. Feeds on larger insects, small vertebrates and perhaps other bats.	Site and study area overall has generically suitable structure for foraging and suitable roosting habitats present in hollow trees. Considered fair potential occurrence foraging over site and study area as part of wider foraging range.  Proposal has only limited impact however fair potential to occur and some further fragmentation, hence <b>Seven Part Test required</b> .
	East-coast Freetail Bat ( <i>Micronomus</i> <i>norfolkensis</i> )	7	V-TSC Act	Specific habitat requirements of this species are poorly known. Has been recorded in habitats ranging from rainforest to dry sclerophyll and woodland, with most recorded in the latter (State Forests 1994). Roosts in small colonies under tree hollows and under loose bark; has been found under house eaves, in roofs and metal caps on telegraph poles. Recorded roosting in roof of	As for Greater Broad-nosed Bat and fair potential to occur. Seven Part Test required.



Animal Group	Common Name (Scientific Name)	Local Records	Legal Status	Habitat/Ecology Profile	Likelihood Of Occurrence? Risk of Significant Impact? Seven Part Test Required?
				churches and schools. Probably forages above forest or woodland canopy, and in clearings adjacent to forest. Most records are of single individuals, and it is likely to occur at low densities over its range.	
	Southern Myotis ( <i>Myotis macropus</i> )	3	V-TSC Act	Tunnel, cave, bridges, old buildings, tree hollow and dense foliage roosting bat which prefers riparian habitat over 500m long with nearby roosting habitat. Key habitats are streams, rivers, creeks, lagoons, lakes and other water bodies. Feeds on aquatic insects and small fish. Has recently been observed foraging in small bodies of water.	Nearest records occur over 6km to the west. Dams on site too small and unlikely to be used for foraging.  Unlikely to occur on site and no risk of significant impact hence 7 Part Tests not undertaken.

A number of other species (see table below) are known or considered potential occurrences within the locality. However due to a number of factors, these species were not considered potential occurrences on site. Thus the proposal is not considered to have a significant impact on the viability of any local population of the subject species and Seven Part Test evaluation was not required.

Table 17: Fauna species unlikely to occur

Preferred Habitat	Species	Site considered unsuitable habitat	Presence of predators likely to have excluded the species	Disturbance history likely to have excluded this species	Lack of local records
Dry Sclerophyll/Open	Hoary Bat (Chalinolobus nigrogriseus)	X			X
Forest/ Woodland	Regent Honeyeater (Xanthomyza phrygia)	X		Х	X

(	9
	7
1	5

Site considered **Presence of predators Disturbance history** Lack of local unsuitable likely to have excluded **Preferred Habitat** likely to have **Species** records excluded the species habitat this species Painted Honeyeater Х X Χ (Grantiella picta) Black-chinned Honeyeater Χ (Melithreptus gularis gularis) eastern subspecies Scarlet Robin Χ Χ Χ (Petroica boodang) Flame Robin Χ Χ Χ (Petroica phoenicea) Hooded Robin Χ Χ (Melanodryas cucullata cucullata) southeastern form **Bush-stone Curlew** Χ Χ (Burchinus grallaris) Diamond Firetail Χ Χ (Stagonopleura guttata) Grey-crowned Babbler Χ Χ Χ (Pomatostomus temporalis temporalis) eastern subspecies White-eared Monarch Χ Χ Χ (Carterornis leucotis) Superb Fruit Dove Χ Χ Rainforest/ Wet (P. superbus) Wompoo Fruit Dove Sclerophyll Forest Χ Χ (Ptilinopus magnificus) Barred Cuckoo Shrike Χ Χ (Coracina lineata)

2
7
/

Preferred Habitat	Species	Site considered unsuitable habitat	Presence of predators likely to have excluded the species	Disturbance history likely to have excluded this species	Lack of local records
	Parma Wallaby ( <i>Macropus parma</i> )	Х	X	X	Х
	Red-legged Pademelon (Thylogale stigmatica)	X			X
	Long-Nosed Potoroo (Potorous tridactylus)	X	×	X	X
	Olive Whistler ( <i>Pachycephala olivacea</i> )	X			X
	Three-toed Snake-tooth Skink (Coeranoscincus reticulatus)	Х		X	X
	Pale-Headed Snake (Hoplocephalus bitorquatus)	X		X	X
	Stephen's Banded Snake ( <i>H. stephensii</i> )	X		X	X
	White-crowned Snake (Cacophis harriettae)	X			X
	Osprey ( <i>Pandion haliaetus</i> )	X			X
Swamp/ Aquatic/	Blue-billed Duck (Oxyura australis)	X			X
Freshwater Wetland/ Estuarine/ Marine	Freckled Duck (Stictonetta naevosa)	Х			X
	Brolga ( <i>Grus rubicunda</i> )	Х			X
	Magpie Goose ( <i>Anseranas semipalmata</i> )	Х			Х



Preferred Habitat	Species	Site considered unsuitable habitat	Presence of predators likely to have excluded the species	Disturbance history likely to have excluded this species	Lack of local records
	Black-necked Stork (Ephippiorhynchus asiaticus)	Х			Х
	Comb-crested Jacana (Irediparra gallinacea)	X			X
	Black Bittern (Dupetor flavicollis)	X		X	
	Australasian Bittern ( <i>Botaurus poiciloptilus</i> )	X		X	X
	Painted Snipe (Rostratula benghalensis)	X		X	X
	White-fronted Chat (Epthianura albifrons)	X			X
	Wallum Froglet ( <i>Crinia tinnula</i> )	X		X	
	Green and Golden Bell Frog ( <i>Litoria aurea</i> )	X		X	X
	Olongburra Sedge Frog ( <i>Litoria olongburensis</i> )	X		X	X
	Glandular Frog ( <i>Litoria subglandulosa</i> )	X		X	X
	Booroolong Frog ( <i>Litoria booroolongensis</i> )	Х		X	Х
	Pouched Frog (Assa darlingtoni)	Х		X	Х
	Stuttering Frog ( <i>Mixophyes balbus</i> )	X			X



Preferred Habitat	Species	Site considered unsuitable habitat	Presence of predators likely to have excluded the species	Disturbance history likely to have excluded this species	Lack of local records
	Giant barred Frog	X			X
	(Mixophyes iteratus)				
	Green-thighed Frog	Χ			Χ
	(Litoria brevipalmata)				
	Sphagnum Frog	X	X	Χ	X
	(Philoria sphagnicolus)				
	Eastern Pygmy Possum	X	X		X
	(Certatetus nanus)				
	Common Planigale	X	X	Χ	X
	(Planigale maculata)				
	Eastern Chestnut Mouse	X		X	X
Shrubland/Heathland/	(Pseudomys gracilicaudatus)				
Grassland	New Holland Mouse	X	X	X	
	(Pseudomys novaehollandiae)				
	Eastern Blossom Bat	X			
	(Syconycteris australis)				
	Grass Owl	X			X
	(Tyto capensis)				
	Ground Parrot	X	X	X	X
	(Pezoporus wallicus wallicus)			,	,



# **Appendix 2: Site flora species list**

Frequency: C Common,

D Dominant at least in some areas,

C Common, U Uncommon,

R Rare on site, few specimens.

#### \* Denotes an introduced species

Common Name	Scientific Name	Frequency
Canopy trees		
Pink Bloodwood	Corymbia intermedia	0
Spotted Gum	Corymbia maculata	0
Tallowwood	Eucalyptus microcorys	D
Forest Red Gum	Eucalyptus tereticornis	0
Grey Ironbark	Eucalyptus siderophloia	D
Small-fruited Grey Gum	Eucalyptus propinqua	D
Understorey trees		
Prickly-leaved Paperbark	Melaleuca stypheliodes	0
Mock Olive	Notelia longifolia	0
Shrubs		
*Lantana	Lantana camara	0
Coffee Bush	Breynia oblongifolia	С
Grasses		
Threeawn Speargrass	Aristida vagans	U
Bushy Hedge-hog Grass	Echinopogon caespitosus	С
	Entolasia marginata	U
Blady Grass	Imperata cylindrical	D
Weeping Grass	Microlaena stipoides	0
Basket Grass	Oplismenus aemulus	С
	Panicum simile	0
Kangaroo Grass	Themeda australis	D
*Caratao Grass	Axonopus fissifolius	С



*Common Crab-grass	Digitaria ciliaris	С
*Panic Veld-grass	Ehrharta erecta,	U
*Sticky Head Grass	Paspalum dilatatum	U
*Kikuyu	Pennisetum clandestinum	С
*Pigeon Grass	Setaria sphacelata	D
Groundcovers		
Kidney Weed	Dichondra repens	0
Twining Glycine	Glycine clandestina	0
Prickly Beard-heath	Leucopogon juniperinus	С
White-root	Pratia purpurascens	С
Bracken	Pteridium esculentum	0
*Farmers Friend	Bidens pilosa	0
*Flatweed	Hypochaeris radicata	С
*Lambs Tongue	Plantago lanceolata	С
*Ragwort	Senecio madagascariensis	С
*Arrow-leaf Sida	Sida rhombifolia	С
*White Clover	Trifolium repens	D
Lianas, Scramblers and Twiners		
Monkey Rope	Parsonsia straminea	С
Sedges, Rushes and Aquatics		
Common Maidenhair	Adiantum aethiopicum	R
Bergalia Tussock	Carex longebrachiata	С
Water Velvet	Azolla pinnata	0
Tall Spike Rush	Eleocharis sphacelata	С
Common Enhydra	Enhydra fluctuans	0
Ground Fern	Hypolepis muelleri	С
Common Rush	Juncus usitatus	С
Creeping Water Pimrose	Ludwigia peploides	0
Swamp Lily	Ottelia ovalifolia	0
Pale Persicaria	Persicaria lapathifolia	0



## SEA | Proposed Residential Estate, Blackhead Rd, Halliday's Point | September 2015

Spotted Knot-weed	Persicaria strigosa	С
Frogmouth	Philydrum lanuginosum	0
River Buttercup	Ranunculus inundatus	U
Forest Buttercup	Ranunculus plebius	0
	Ranunculus inundatus	С
Rough-seed Bulrush	Schoenoplectus mucronatus	С
	Sparganium subglobosum	0
Cumbungi	Typha orientalis	U
Spiny-headed Matrush	Lomandra longifolia	С
-	Lomandra sp.	U
-	Lepidosperma laterale	0



# **Appendix 3: Hollow Bearing Tree Data**

#### Table 18: Hollow-bearing tree data

					Hollows		s				
Number	Species	Height	DBH	Latitude	Latitude Longitude		Trunk			Limbs	
Number	Openics	Hoight	5511	Latitado	Longitude	Small (<5cm)	Medium (5-15cm)	Large (>15cm)	Small (<5cm)	Medium (5-15cm)	Large (>15cm)
H1	Small-fruited Grey Gum	20-23	60	-32.05913	152.50122		1 (potential)				
H2	Small-fruited Grey Gum	18-20	75	32.06142	152.50188		1 (potential)				



# **Appendix 4: Core Koala Habitat Assessment**

## 1.0 Potential Koala Habitat Assessment

As detailed in section 5.1, the site contains Potential Koala Habitat, hence Part 2 of SEPP 44 applies.

## 2.0 Core Koala Habitat Assessment

## 2.1 Introduction

# 2.1.1 Koala Ecology

## 2.1.1.1 Diet

## 2.1.1.1.1 General Ecology

Koalas feed primarily but not exclusively on (and also intra-specifically, depending on poorly understood edaphic, chemical and socio-behavioural factors) selected species of the genus *Eucalyptus*. Nationally, they have been observed feeding or resting in about 120 eucalypt species (66 in NSW) and 30 non-eucalypt (7 in NSW) species. In the Hastings and Macleay regions, some eucalypt species not listed under Schedule 2 of SEPP 44 that are known to be used by Koalas are: *E. amplifolia, E. seeana* and *E. propinqua*. Non-endemic species also used by koalas include *E. nicholii* and *E. citriodora*.

Some non-eucalypt species reported to be used for feeding or other behavioural purposes (some in this region) are *Acacia costata*, *A. mearnsii*, *A. melanoxylon*, *Allocasuarina torulosa*, *Bombax malabrica*, *Lophostemon conferta*, *L. suaveolens*, *Exocarpus cupressiformis*, *Leptospermum laevigatum*, *Melaleuca ericifolia*, *M. quinquenervia*, *Pinus radiata* and *Cinnamonum camphora* (Martin and Lee 1984, Kel Mackay pers. comm.). Koalas have also been observed using trees with dense foliage or retreating to rainforest during adverse weather such as high temperatures, strong wind or heavy rain (Jurskis and Potter 1997).

Research by the Australian Koala Foundation (AKF) suggests that usage of habitat by koalas may be a function of the abundance of the present species. The AKF describes Primary Habitat as areas where the dominant tree species are preferred browse species, with their usage being independent of the species' density. However, in some areas, a species considered a secondary browse species may be preferentially used as a primary tree, often where its occurrence in the area is infrequent.

A koala food tree is usually identified by a significant number of scats at its base, though such trees may also be used for roosting. Contrary to a long held assumption though, observation of Koalas resting in a tree does not always indicate it is a feed tree (Phillips 2000b, NPWS 2003).



Koalas appear to prefer young leaves rather than mature leaves, and preferred foliage usually has a threshold for minimum moisture content (which may vary seasonally) and nitrogen content (Jurskis and Potter 1997, Pahl and Hume 1990). Other studies have also shown threshold levels for essential oils, with preferred species having more volatile oils and less heavy oils (Hume 1995); preferences for higher concentrations of crude protein, phosphorous and potassium, and lower concentrations of fibre (Ullrey et al 1981); and more simple sugars and less complex sugars (Osawa 1993). These components all vary interspecifically and intraspecifically, and factors such as species, age, size and crown condition also influence the physiological processes that ultimately affect nutritional quality and palatability, especially in a suboptimal environment (Jurskis and Potter 1997).

Species, individual tree and foliage selection for browsing by koalas hence, is still poorly understood. In addition to the above, it also varies with season (which may be an indication of varying nutritional value), as well as location (koalas may feed on one particular species at a specific location, and ignore it at another); and may also be influenced by local abundance of food species, as well as social organisation of the population (Hindell and Lee 1990; Reed, Lunney and Walker 1990). As mentioned above, nutritional quality of individual trees may also be a factor, with nutrition shown to vary inter and intraspecifically (Braithwaite, Turner and Kelly 1983, Anon 1999).

Usage may also be determined by site-dependant edaphic factors eg soil type (Sharp and Phillips 1999), which affects the nutrient quality of forage. A gradient in nutrient concentration in soils and foliage is a major determinant of the distribution of arboreal fauna (Anon 1999, Gibbons and Lindenmayer 2002). Forest consisting of primary browse species associations located on deep, fertile soils on floodplains, in gullies and along watercourses are generally considered preferred habitat. This may possibly be a reflection of the nutritional value of the foliage.

Other research suggests that concentrations of plant chemical defences (especially diformyl-phloroglucinols or DFPs) may be a key factor. Koalas may be selecting trees with lower concentrations of DFPs. This would suggest that Koala preference is not based on species, but on an individual tree basis, as DFP level vary intraspecifically as well as interspecifically (Anon 1999). DFP level also does not appear to vary due to environmental factors, as trees of the same species within the same area can vary widely (Anon 1999).

Structural features may also be important in individual tree selection eg on hot days, koalas are often observed in trees with greater foliage cover. Large trees are thought by some researchers to be preferred for their greater amount of foliage which reduces the need for returning to the ground to move to another tree, and thus risking predator attack (Hindell and Lee 1990; Reed, Lunney and Walker 1990) although research in other areas has found highest activity on younger trees eg 20-30cm trunk dbh (Mackay 1996) which could be a function of nutrition (eg varies with vigour/health or age) or forest structure (eg age classes may have been modified by logging) (Jurskis and Potter 1997).

Research for the Pine Creek State Forest KPOM (Smith and Andrews 1997) found a preference for trees with trunk dbh 40-100cm (and a dislike for <20cm dbh), while Lunney *et al* (1999) found a preference for trees from 50-60cm dbh in the Coffs Harbour area.



Jurskis and Potter (1997) suggest that climbing "mechanics" may be a factor, as they found Koalas near Eden to prefer trees 30-90cm diameter. They suggest Koalas climb more efficiently if tree diameter is close to the combined reach of the forelegs, and are physically/mechanically disadvantaged when tree width is significantly less than the Koalas reach.

## 2.1.1.1.2 North Coast Preferred Species

Phillips (2000a) produced a list of Primary, Secondary and Tertiary preferred browse species per Koala Management Area for NSW, which are detailed in the draft Koala Recovery Plan (NPWS 2003). For the North Coast Management area, the following table lists the species considered as Primary, Secondary and Tertiary Species that occur in the LGA:

Table 19: Preferred Koala browse species in the LGA

Source (DECC 2008)

Primary	Secondary	Tertiary
Tallowwood (E. microcorys)	Small Fruited Grey Gum (E. propinqua)	Thin-Leaved Stringybark (E. eugenioides)
Forest Red Gum ( <i>E. tereticornis</i> )	Grey Gum (E. biturbinata)	White Stringybark ( <i>E. globoidea</i> )
Swamp Mahogany ( <i>E. robusta</i> )	Narrow-Leaved Red Gum (E. seeana)	Blue-Leaved Stringybark (E. agglomerata)
Cabbage Gum (E. amplifolia)	Red Mahogany (E. resinifera)	
	Slaty Red Gum (E. glaucina)	

In addition to this, the GTCC CKPOM (AKF 2002) has produced a list of Primary, Secondary and Tertiary preferred browse species for the shire:

Table 20: Preferred Koala browse species in the LGA

(Source: AKF 2002)

Primary	Secondary	Tertiary
Tallowwood (E. microcorys)	Small Fruited Grey Gum (E. propinqua)	Cabbage Gum (E. amplifolia)
Forest Red Gum ( <i>E. tereticornis</i> )	Ironbark (E. siderophloia)	Ribbon Gums (E. viminalis/E. nobilis)
Swamp Mahogany (E. robusta)	Grey Ironbark (E. placita/E. paniculata)	Messmate Stringybark (E. obliqua)
	Thin-Leaved Stringybark ( <i>E. eugenioides</i> )	

The significance of this information is that several of the species previously considered (mostly on the basis of observation of Koalas within these trees) to be Primary Preferred Browse Species in the Shire (Connell Wagner 2000a, 2000b) ie Blackbutt, Scribbly Gum and *Melaleuca quinquenervia*, are not listed even as Tertiary species. As noted above, the basis of the draft Koala Recovery Plan refutes the assumption that the observation of a Koala within a specific tree can be



considered a reliable indicator of the tree being a preferred food species (NPWS 2003, Phillips 2000a, 2000b).

Most significantly, Scribbly Gum (*E. signata*), currently listed as a Primary Preferred Browse Species under SEPP 44, is not listed, while two other species not listed in Schedule 2 are considered Primary Browse. Personal communication (2002) with Dr Phillips led to advice following extensive work in the Hastings area (eg Area 13 – Thrumster) for Hastings Council that Scribbly Gum (as well as Blackbutt and *Melaleuca quinquenervia*) was not a preferred browse species. These species are often in association with preferred species such as Tallowwood and Swamp Mahogany, and hence Koala use of these non-browse species was considered to be either due to non-foraging purposes (eg shelter) or detection of scats falling from the adjacent food tree. However, Scribbly Gum and other species such as Broad-Leaved Paperbark may be used intensively in some situations even constituting (via other evidence) Core Koala Habitat as found by this consultant (Darkheart 2004m, 2004q). Consequently, it is considered by this consultant that each site should be treated individually, in order to encompass the full range of habitats and browse species utilised by Koalas, and the circumstances they exist in.

## 2.1.1.2 Population and Life Cycle Characteristics

Koalas are solitary, and territorial (particularly males), yet live in established, sedentary polygynous breeding aggregates arranged in matrix of overlapping home ranges, whose size varies according to sex (males tend to be larger so that they overlap the ranges of several females), and carrying capacity of the habitat (usually measured in terms of density of primary browse species) (Phillips and Callaghan 1995). These aggregates basically consist of an alpha (dominant) male, with his harem of at least 2-4 females and their offspring (juveniles and/or sub-adult koalas) of varying stages of maturity and independency (Phillips 1997).

Adult koalas appear to generally avoid each other, except during mating season (generally warmer months from Spring, but as early as July-August) when the males actively seek females, with most births occurring late November-March (Martin and Lee 1984). Social cohesion is maintained in a population by interactions through common tree usage, scent marking, vocalisations and agonistic behaviour patterns (Phillips 1997).

A Koala may live for around 15 years (especially females, though 8-10yrs is likely to be the average age), with breeding for most females occurring at 1.5-2years, and for males about 4 years (when they reach a sufficient size to defend a territory) (Martin and Lee 1984, Biolink 2005b). Young remain in the pouch for 5-6 months, and associate with the mother until at least about 11 months (and up to 2 years), after which they disperse into a population (generally coinciding with reaching sexual maturity).

Female koalas do not necessarily breed every year; perhaps due to the dependence on quality foraging resources (dependant on variety of factors eg seasonality and condition of habitat), density of other breeding females/competition for resources, demand for high site philopatry (movement is restricted to known areas within their home range with high quality forage potential required for lactation), and the physiological demand of raising offspring (Phillips 1997).

Young, sub-dominant and senescent males are often forced into secondary habitats by dominant



males. Such habitat is generally located on the outer periphery of the core breeding/high quality habitat, and characterised by poorer soils, greater disturbance, and lower frequency/poorer condition of preferred browse species (Martin and Lee 1984). These animals have more ephemeral home ranges, sometimes moving between established populations, which is desirable for maintaining genetic flow. Consequently though, this group has a higher mortality rate (Phillips 1997).

## 2.1.1.3 Home Range and Home Range Trees

#### (a) Home Range

Home range is the territory of a single koala, usually occupied for at least several years, or more commonly throughout its life (Phillips 1997, Sharp and Phillip 1999). Size may vary from a hectare to hundreds of hectares (eg Jurskis and Potter 1997 report home ranges of 38-520ha, with average of 169ha, near Eden); varying with habitat quality (eg if primary browse species dominate the tree component, home range size is expected to be small and carrying capacity high), sex (males have larger territories and may make forays into other areas), age of the animals (eg sub-adults versus adults), and location (Jurskis and Potter 1997, Phillips 1997, Sharp and Phillip 1999).

Home range and hence Koala density varies per region due to the above factors. For example, Jurskis and Potter (1997) collated Koala densities from Queensland to Victoria, and showed Koala density ranging from 0.006-7.5 Koalas/ha. Koalas have been recorded at very low densities in areas as a result of dispersed food resources and possibly due to historical disturbances eg clearing of fertile lands for agriculture (eg Jurskis and Potter 1997). Within such large home ranges, a few specific areas may be subject to a relatively higher level of use, while others are less commonly used (Jurskis and Potter 1997).

As mentioned previously, the alpha male has a large home range to overlap those of his females, thus he may include secondary (lower quality) habitat within his home range to achieve this. The alpha male's home range is also vigorously defended from other males to ensure rights to food resources and females (Phillips 1997).

In the initial stages of independence, a young female koala usually remains within its mother's home range for about a year, until they establish their own, often overlapping with their mother's, or dispersing to other aggregates. In contrast, a young male is often turned out of the maternal home range (usually around 2 years of age), and becomes a nomad (forced out of other koala home ranges by the dominant males especially during breeding season) for up to 3-4 years, until they are of sufficient size to establish their own home range. During their younger years, these males may be forced into marginal habitats, and become more generalist in their dietary intake.

Both sexes may travel and are also capable of traversing large distances, depending on demand (eg up to 50km over a few weeks or months), which is more often driven by the need to find other koalas (ie to mate), than potential habitat (Phillips 1997). Movements, distances and reasons for such are considered complex and poorly understood (Dr Steven Phillips, pers. comm.). Distance travelled per day will vary with many factors such as topography, distance between forage trees, season/climate, breeding state, and threats. Koalas have been recorded moving from 10m to several hundred metres during the day, and >1.3km overnight when they are typically more active



(Jurskis and Potter 1997, Kel Mackay pers. comm.). Movement is greatest during the breeding season, especially by males (Kel Mackay, pers. comm.), with a female recorded moving 2.6km out of its range to mate, presumably in response to male territorial calls, and returned to its home range (Lee and Martin 1998, Lee *et al* 1998).

## (b) Home Range Trees

Within a home range, a few specific trees (*home range trees*) are used by koalas to mark territories and identify individual koalas. Such trees are often recognisable by heavy scratching and collections of scats close to the tree base, and may also have significant forage value (Phillips and Callaghan 1995, Hume 1989). Male koalas may leave their scent by rubbing the gland on their chest against the bark. Koalas frequently return to these trees, or deliberately seek them out during travel (koalas have been recognised to have the ability to know where they are and return to a discrete location (Phillips 1997). Such trees are very important as they maintain social cohesion through identification of population members and assist geographical location (Phillips 1997, Sharp and Phillips 1999).

## 2.1.2 Definition of Core Koala Habitat

Under SEPP 44, Core Koala Habitat is defined as "an area of land with a resident population of koalas, as evidenced by attributes such as breeding females (that is, females with young) and recent sightings of and historical records of a koala population" (Source: State Environment Planning Policy No. 44 - Koala Habitat Protection).

The definition "an area of land" is interpreted as the land to which the development application applies (if it exceeds 1ha in area, together with any land in the same ownership).

Information to determine if a resident population of koalas exists on the site was obtained by direct survey of the site using standard survey techniques (direct survey of koalas, call playback, scat searches, and tree usage/activity levels assessment) and review of relevant published information and records.

## 2.2 METHODS AND RESULTS

## 2.2.1 Literature Review

Koala records in the area are abundant, with 62 recorded in a10km radius by the OEH Bionet/ Atlas of Wildlife (2015a). No Koalas records occur on the site, however there are several proximate records in the Tallwoods area directly to the north however these are from 2001 to 2006.

A cluster of records also occur nearby around Blackhead and Diamond Beach (OEH 2015a).



# 2.2.2 Field Survey

## 2.2.2.1 Methods

The site was surveyed for Koalas by the following methods:

- Intensive diurnal searches over 1 day
- Scat searches undertaken in accordance with the Spot Assessment Technique (SAT).
- Spotlighting for 1 night
- Searches for definitive Koala scratches.

Searches for scats consisted of checking the ground and leaf litter in a 2m radius around a designated tree. This technique is recognised as a very efficient method of detecting Koala presence, and in some instances, is a method used to identify areas of major Koala activity/significance eg Core Koala Habitat (Phillips and Callahan 1995, 2000, Biolink 2009, 2005a, 2005b, Jurskis and Potter 1997, NPWS 2001, 2004a).

This technique is limited by the following factors:

- Scat life scats naturally deteriorate over time due to insect attack, weather condition (eg rain), fire (though scats have been recorded surviving wildfire) and other disturbances eg mowing and slashing, bulldozing, etc.
- Groundcover/leaf litter density: Scats may be hidden in dense groundcover or leaf litter, or searches may be physically impossible in areas of tall, dense groundcover, or waterlogged/swampy areas.
- *Identification*: The observer must be able to identify Koala scats and scratches from other scats and scratches.
- Bark type: Rough barked trees do not show evidence of scratch marks like smooth barked gums, thus identification or even detection of climbing may not be determinable. Scratch marks are not usually obvious on Tallowwood unless the tree is heavily used, for example a home range tree. The only smooth-barked trees on the site were Forest Red Gum



### **2.2.2.2 Results**

#### **Direct Observations and Secondary Evidence**

No Koalas were directly observed during the survey.

#### **SAT Surveys**

No direct or indirect evidence of Koala's was observed during the field

A number of old animal scratches were found on the smooth-barked Grey Gums on site, however none were attributed to Koalas.

#### **Spotlighting**

No Koalas were observed during the spotlighting surveys.

## 2.3 DISCUSSION AND CONCLUSION

SEPP 44 defines Core Koala Habitat as "an area of land with a resident population of koalas, as evidenced by attributes such as breeding females (that is, females with young) and recent sightings of and historical records of a koala population". The attributes are provided as examples of only <u>some</u> of characteristics a Core Koala Habitat may demonstrate, and thus to meet the definition of Core Koala Habitat, a site does not necessarily need to show all of these attributes, and may even show other evidence indicating the site is Core Koala Habitat.

In regards to the two identified attributes though, the following is provided:

- 1) "Breeding females (that is, females with young)". This survey failed to detect any evidence of breeding female Koalas on site.
- 2) "Recent sightings and historical records of a Koala population". As mentioned previously no Koalas were observed during the survey, also no indirect evidence of Koala activity was found during the SAT survey. Thus, there is a possibility that Koala may have on association used the site, however it would only form a very small part of a single Koalas territory or be used as transitory habitat.

Despite the occurrence of Potential Koala Habitat on site, the lack of direct or indirect evidence of Koala activity suggests that there is only a low chance of occasional occurrence. This was not unexpected given the fragmented landscape and extent of habitat modification in the study area. As the site does qualify as an area of significant Koala activity and there have been no recent sightings or historical records of Koalas, the site is not Core Koala Habitat and hence a Koala Plan of Management is not required for the proposal.